





# Te Ara Tipuna Trail Application

Under Section 96 of the Resource Management Act 1991.

All information provided in your submission is available to the public (on request).

Submissions must be lodged before 5pm Friday 7 February 2025.

You can email your submission to: notifiedRC@gdc.govt.nz

LODGING INFORMATION			
	Reference Number	RCS250125211	
Submitted on		2025-01-17T00:50:52.870068+13:00	

1. PERSON MAKING SUBMISSION			
Name in full	Moana-Te Purei		Maera Kaare
	Surname		First Name
3578 Te Araroa Road, Te Araroa, Gisborne 4050			
Address	Address		
0221942180			
Mobile		Other phone	
mkm.in.oz@gmai	mkm.in.oz@gmail.com		
Email address			

2. SUBMISSION O	2. SUBMISSION ON		
Application Number	Gisborne District Council: LU-2023-112074-00; DL-2023-112075-00; LR-2023-112076-00; LL-2023-112077-00; LV-2023-112078-00  Bay of Plenty Regional Council: RM23-0508-AP  Ōpōtiki District Council: RC2024-04		
Name of Applicant	Te Ara Tipuna Trail Charitable Trust		
Type of Resource Cons	sent applied for	Land Use, Discharge to Land, Land Disturbance, Land Use - Vegetation	
Brief description of pro	posed activity	Construction & use of a shared trail from Makorori (in the South) round to Opotiki (in the North of the East Coast)	
Position on application	oppose		











I do not support this 500km long walkway being constructed over multiple sites of my private land and trusts I am directly involved with from Opotiki to Gisborne

I appose wildlife and flora/fauna, ecosystems and habitats being unnecessarily sacrificed to make way for this proposed path

I do not believe the trust involved assurances, or that ample time was given to make the public aware as to what was being planned with our land, and only have till the 7th of February to make an apposing submission

I appose my lands and trust lands I am involved with be used in someone this applying trusts activities

The reasons for making my submission are (briefly describe the reasons for your views:

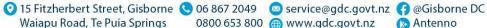
The reasons I appose are because this track is forcast to cross/be on my lands and trusts lands I'm active with at multiple points between opotiki and gisborne

I wish the Commissioner Panel to make the following decision (give details, including the nature of any conditions sought):

Say no the resource consents

3. Please indicate:			
I wish to speak at the Hearing in support of my submission	No		
Would you consider presenting a joint case with others who have made a similar submission?	Yes		

4. Confirmation	
Are you submitting this form on behalf of another person?	No
I confirm that all the above details are correct	TRUE















# Te Ara Tipuna Trail Application

Under Section 96 of the Resource Management Act 1991.

All information provided in your submission is available to the public (on request).

Submissions must be lodged before 5pm Friday 7 February 2025.

You can email your submission to: notifiedRC@gdc.govt.nz

LODGING INFORMATION			
	Reference Number	RCS250125226	
	Submitted on	2025-01-17T03:43:57.2358288+13:00	

	1. PERSON MAKING SUBMISSION			
	Name in full	Morrison		Chanel
	Surname			First Name
	325 Nikau Street, Saint Leonards, Hastings 4120			
	Address	ddress		
		0210 7		57 283
Mobile		Other phone		
	dannyremorrison@gmail.com			
	Email address			

2. SUBMISSION O	2. SUBMISSION ON		
Application Number	Gisborne District Council: LU-2023-112074-00; DL-2023-112075-00; LR-2023-112076-00; LL-2023-112077-00; LV-2023-112078-00  Bay of Plenty Regional Council: RM23-0508-AP  Ōpōtiki District Council: RC2024-04		
Name of Applicant	Te Ara Tipuna Trail Charitable Trust		
Type of Resource Cons	sent applied for	Land Use, Discharge to Land, Land Disturbance, Land Use - Vegetation	
Brief description of pro	posed activity	Construction & use of a shared trail from Makorori (in the South) round to Opotiki (in the North of the East Coast)	
Position on application	oppose		











Of Te Ara Tipuna and the planned pathway they have

The reasons for making my submission are (briefly describe the reasons for your views:

We believe this does not align with our own principles and would ruin the structure of any and all of the land.

I wish the Commissioner Panel to make the following decision (give details, including the nature of any conditions sought):

That Te Ara Tipuna be shutdown and the council fix the from the natural disasters from the past few years.

3. Please indicate:		
I wish to speak at the Hearing in support of my submission	No	
Would you consider presenting a joint case with others who have made a similar submission?	Yes	

4. Confirmation		
Are you submitting this form on behalf of another person?	No	
I confirm that all the above details are correct	TRUE	















# Te Ara Tipuna Trail Application

Under Section 96 of the Resource Management Act 1991.

All information provided in your submission is available to the public (on request).

Submissions must be lodged before 5pm Friday 7 February 2025.

You can email your submission to: notifiedRC@gdc.govt.nz

LODGING INFORMATION			
	Reference Number	RCS250125246	
	Submitted on	2025-01-17T06:30:09.2525495+13:00	

1. PERSON MAKING SUBMISSION				
Name in full	Harrison		Leo	
	Surname		First Name	
324 Waikawa Road, RD 1, Tokomaru Bay 4079				
Address	Address			
0274696938	0274696938		0274 696 928	
Mobile C		Other phone		
mlharrison86@gn	mlharrison86@gmail.com			
Email address				

2. SUBMISSION O	N		
Application Number	Gisborne District Council: LU-2023-112074-00; DL-2023-112075-00; LR-2023-112076-00; LL-2023-112077-00; LV-2023-112078-00  Bay of Plenty Regional Council: RM23-0508-AP  Ōpōtiki District Council: RC2024-04		
Name of Applicant	Te Ara Tipuna Trail Charitable Trust		
Type of Resource Consent applied for		Land Use, Discharge to Land, Land Disturbance, Land Use - Vegetation	
Brief description of proposed activity		Construction & use of a shared trail from Makorori (in the South) round to Opotiki (in the North of the East Coast)	
Position on application	٦		oppose











I strongly oppose resource consent for my property 324 Waikawa Road, Waipiro where track is proposed

The reasons for making my submission are (briefly describe the reasons for your views:

I don't not authorize access through my property in this project.

I wish the Commissioner Panel to make the following decision (give details, including the nature of any conditions sought):

3. Please indicate:	
I wish to speak at the Hearing in support of my submission	No
Would you consider presenting a joint case with others who have made a similar submission?	Yes

4. Confirmation		
Are you submitting this form on behalf of another person?	No	
I confirm that all the above details are correct	TRUE	















# Te Ara Tipuna Trail Application

Under Section 96 of the Resource Management Act 1991.

All information provided in your submission is available to the public (on request).

Submissions must be lodged before 5pm Friday 7 February 2025.

You can email your submission to: notifiedRC@gdc.govt.nz

LODGING INFORMATION	
Reference Number	RCS250125409
Submitted on	2025-01-17T08:56:22.8499637+13:00

	1. PERSON MAKING SUBMISSION			
	Name in full	Maxwell		Tasmyn
		Surname		First Name
	14 Woodlands Road, Opotiki 3122			
Address				
			027900	0034
Mobile O		Other phone		
	tazmax@hotmail.co.nz			
	Email address			

2. SUBMISSION O	N		
Application Number	Gisborne District Council: LU-2023-112074-00; DL-2023-112075-00; LR-2023-112076-00; LL-2023-112077-00; LV-2023-112078-00  Bay of Plenty Regional Council: RM23-0508-AP  Ōpōtiki District Council: RC2024-04		
Name of Applicant	Te Ara Tipuna Trail Charitable Trust		
Type of Resource Consent applied for		Land Use, Discharge to Land, Land Disturbance, Land Use - Vegetation	
Brief description of proposed activity		Construction & use of a shared trail from Makorori (in the South) round to Opotiki (in the North of the East Coast)	
Position on application	٦		oppose











I oppose all of it and any negotiations around it.

The reasons for making my submission are (briefly describe the reasons for your views:

It's an inconsiderate, greedy and disrespectful proposal and act to land owners and locals.

I wish the Commissioner Panel to make the following decision (give details, including the nature of any conditions sought):

Oppose any negotiation to do with the walking track. The local people don't want it.

3. Please indicate:	
I wish to speak at the Hearing in support of my submission	No
Would you consider presenting a joint case with others who have made a similar submission?	Yes

4. Confirmation		
Are you submitting this form on behalf of another person?	No	
I confirm that all the above details are correct	TRUE	















# Te Ara Tipuna Trail Application

Under Section 96 of the Resource Management Act 1991.

All information provided in your submission is available to the public (on request).

Submissions must be lodged before 5pm Friday 7 February 2025.

You can email your submission to: notifiedRC@gdc.govt.nz

LODGING INFORMATION	
Reference Number	RCS250125433
Submitted on	2025-01-17T09:02:45.6080343+13:00

1. PERSON MAKING SUBMISSION				
Name in full	Robertson		Jean	
	Surname		First Name	
10057D State Highway 35, RD 3, Opotiki 3199				
Address				
02102747880 075253869				
Mobile Other phone				
jeanoplastic@gmail.com				
Email address				

2. SUBMISSION O	N		
Application Number	Gisborne District Council: LU-2023-112074-00; DL-2023-112075-00; LR-2023-112076-00; LL-2023-112077-00; LV-2023-112078-00  Bay of Plenty Regional Council: RM23-0508-AP  Ōpōtiki District Council: RC2024-04		
Name of Applicant	Te Ara Tipuna Trail Charitable Trust		
Type of Resource Consent applied for		Land Use, Discharge to Land, Land Disturbance, Land Use - Vegetation	
Brief description of proposed activity		Construction & use of a shared trail from Makorori (in the South) round to Opotiki (in the North of the East Coast)	
Position on application	٦		oppose









I Oppose to the application as a whole, several points of concern come to mind when reading the application for Te Ara Tipuna Trail, the application makes assumptions that threaten my property rights are what concern me the most as Te Ara Tipuna plan to put the trail right on my front lawn, I do not consent to anyone building on my property that is rightfully ours since arrival of Te Whanau-A-Apanui decendants.

The reasons for making my submission are (briefly describe the reasons for your views:

I oppose as I am a landowner who will directly face complications due to the Te Ara Tipuna Trail, the lack of privacy I will endure as a sole elderly female resident on property 10057D/10057E this concerns me dearly based off the fact that I will no longer live in privacy and that this Trail will open space for my safety to be impaired by members of the public who are stagers to the fact. If you refer to the GIS Map you have provided on the Gisborne District Council/Te Ara Tipuna Trails web page, you will see that there is no close neighbouring houses if I may feel i need help due to personal safety issues.

I wish the Commissioner Panel to make the following decision (give details, including the nature of any conditions sought):

To bin this plan as it is a breach of my landowner rights, it raises personal safety concerns and disregards our cultural insensitivities for the community as a whole, this brings frustration to myself as this has been planned by outside communities for your gain and for our misery.

3. Please indicate:		
I wish to speak at the Hearing in support of my submission	No	
Would you consider presenting a joint case with others who have made a similar submission?	No	

4. Confirmation	
Are you submitting this form on behalf of another person?	No
I confirm that all the above details are correct	TRUE













# Te Ara Tipuna Trail Application

Under Section 96 of the Resource Management Act 1991.

All information provided in your submission is available to the public (on request).

Submissions must be lodged before 5pm Friday 7 February 2025.

You can email your submission to: notifiedRC@gdc.govt.nz

LODGING INFORMATION		
	Reference Number	RCS250125597
	Submitted on	2025-01-17T09:43:39.103293+13:00

1. PERSON MAKING SUBMISSION			
Name in full	Teddy		Tatanera
	Surname		First Name
7020 State Highway 35, RD 3, Opotiki 3199			
Address			
64223825073			
Mobile Other phone			
tatanera.teddy@outlook.com			
Email address			

2. SUBMISSION ON			
Application Number	Gisborne District Council: LU-2023-112074-00; DL-2023-112075-00; LR-2023-112076-00; LL-2023-112077-00; LV-2023-112078-00  Bay of Plenty Regional Council: RM23-0508-AP  Ōpōtiki District Council: RC2024-04		
Name of Applicant	Te Ara Tipuna Trail Charitable Trust		
Type of Resource Consent applied for		Land Use, Discharge to Land, Land Disturbance, Land Use - Vegetation	
Brief description of proposed activity		Construction & use of a shared tr South) round to Opotiki (in the Nor	`
Position on application			oppose











Clearly state which parts of the application you support or oppose or wish to have amended: The reasons for making my submission are (briefly describe the reasons for your views: I wish the Commissioner Panel to make the following decision (give details, including the nature of any conditions sought):

3. Please indicate:	
I wish to speak at the Hearing in support of my submission	No
Would you consider presenting a joint case with others who have made a similar submission?	No

4. Confirmation	
Are you submitting this form on behalf of another person?	No
I confirm that all the above details are correct	TRUE















# Te Ara Tipuna Trail Application

Under Section 96 of the Resource Management Act 1991.

All information provided in your submission is available to the public (on request).

Submissions must be lodged before 5pm Friday 7 February 2025.

You can email your submission to: notifiedRC@gdc.govt.nz

LODGING INFORMATION		
	Reference Number	RCS250125763
	Submitted on	2025-01-17T10:38:42.3384221+13:00

1. PERSON MAKING SUBMISSION			
Name in full	Robertson		Raiha
	Surname		First Name
10057A State Highway 35, RD 3, Opotiki 3199			
Address			
0210620439 073253967		967	
Mobile Other phone			
nan pa21@yahoo.com.au			
Email address			

2. SUBMISSION ON			
Application Number	Gisborne District Council: LU-2023-112074-00; DL-2023-112075-00; LR-2023-112076-00; LL-2023-112077-00; LV-2023-112078-00  Bay of Plenty Regional Council: RM23-0508-AP  Ōpōtiki District Council: RC2024-04		
Name of Applicant	Te Ara Tipuna Trail Charitable Trust		
Type of Resource Consent applied for		Land Use, Discharge to Land, Land Disturbance, Land Use - Vegetation	
Brief description of proposed activity		Construction & use of a shared tr South) round to Opotiki (in the Nor	`
Position on application			oppose









I oppose to Te Ara Tipuna Trails as this is a breach of all landowner rights, myself from my property are not at public access to the beach below our property, therefore ourselves are unable to walk through neighbouring properties to access the beach so why should you, there are no rights given to your organisation to gain access to the beach let alone to the public members who do not whakapapa to Raukokore.

The reasons for making my submission are (briefly describe the reasons for your views:

Concerns of land grabbing.

land grabbing of the whenua, taking from a small vulnerable community and land that we have looked after with no previous council help, it is my right as a local landowner to speak with the majority of Raukokore community to oppose and deny consent to Te Ara Tipuna Trail.

I wish the Commissioner Panel to make the following decision (give details, including the nature of any conditions sought):

Terminate Te Ara Tipuna Trail immediately.

3. Please indicate:	
I wish to speak at the Hearing in support of my submission	No
Would you consider presenting a joint case with others who have made a similar submission?	No

4. Confirmation	
Are you submitting this form on behalf of another person?	No
I confirm that all the above details are correct	TRUE















# Te Ara Tipuna Trail Application

Under Section 96 of the Resource Management Act 1991.

All information provided in your submission is available to the public (on request).

Submissions must be lodged before 5pm Friday 7 February 2025.

You can email your submission to: notifiedRC@gdc.govt.nz

LODGING INFORMATION		
	Reference Number	RCS250125771
	Submitted on	2025-01-17T10:40:25.5175115+13:00

1. PERSON MAKING SUBMISSION					
Name in full	Robertson		Jean		
	Surname		First Name		
10057D State Hig	10057D State Highway 35, RD 3, Opotiki 3199				
Address	Address				
02102747880 073253869					
Mobile Other phone					
jeanoplastic@gmail.com					
Email address					

2. SUBMISSION ON				
Application Number	Gisborne District Council: LU-2023-112074-00; DL-2023-112075-00; LR-2023-112076-00; LL-2023-112077-00; LV-2023-112078-00  Bay of Plenty Regional Council: RM23-0508-AP  Ōpōtiki District Council: RC2024-04			
Name of Applicant	Te Ara Tipuna Trail Charitable Trust			
Type of Resource Consent applied for		Land Use, Discharge to Land, Land Use - Lake/Riverbed, Land Disturbance, Land Use - Vegetation Clearance		
Brief description of proposed activity		Construction & use of a shared trail from Makorori (in the South) round to Opotiki (in the North of the East Coast)		
Position on application			oppose	











I Oppose to the application as a whole, several points of concern come to mind when reading the application for Te Ara Tipuna Trail, the application makes assumptions that threaten my property rights are what concern me the most as Te Ara Tipuna plan to put the trail right on my front lawn, I do not consent to anyone building on my property that is rightfully ours since arrival of Te Whanau-A-Apanui decendants.

The reasons for making my submission are (briefly describe the reasons for your views:

I oppose as I am a landowner who will directly face complications due to the Te Ara Tipuna Trail, the lack of privacy I will endure as a sole elderly female resident on property 10057D/10057E this concerns me dearly based off the fact that I will no longer live in privacy and that this Trail will open space for my safety to be impaired by members of the public who are stagers to the fact. If you refer to the GIS Map you have provided on the Gisborne District Council/Te Ara Tipuna Trails web page, you will see that there is no close neighbouring houses if I may feel i need help due to personal safety issues.

I wish the Commissioner Panel to make the following decision (give details, including the nature of any conditions sought):

To bin this plan as it is a breach of my landowner rights, it raises personal safety concerns and disregards our cultural insensitivities for the community as a whole, this brings frustration to myself as this has been planned by outside communities for your gain and for our misery.

3. Please indicate:	
I wish to speak at the Hearing in support of my submission	No
Would you consider presenting a joint case with others who have made a similar submission?	No

4. Confirmation		
Are you submitting this form on behalf of another person?	No	
I confirm that all the above details are correct	TRUE	













# Te Ara Tipuna Trail Application

Under Section 96 of the Resource Management Act 1991.

All information provided in your submission is available to the public (on request).

Submissions must be lodged before 5pm Friday 7 February 2025.

You can email your submission to: notifiedRC@gdc.govt.nz

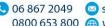
LODGING INFORMATION		
Reference Number	RCS250125790	
Submitted on	2025-01-17T10:46:40.8946982+13:00	

1. PERSON MAKING SUBMISSION				
Name in full	C'Connor		Mohi	
	Surname		First Name	
68 Tarbet Street, I	68 Tarbet Street, Flaxmere, Hastings 4120			
Address	Address			
0212677746 0212677746				
Mobile Other phone				
mathewhaenga@gmail.com				
Email address				

2. SUBMISSION ON				
Application Number	Gisborne District Council: LU-2023-112074-00; DL-2023-112075-00; LR-2023-112076-00; LL-2023-112077-00; LV-2023-112078-00  Bay of Plenty Regional Council: RM23-0508-AP  Ōpōtiki District Council: RC2024-04			
Name of Applicant	Te Ara Tipuna Trail Charitable Trust			
Type of Resource Consent applied for		Land Use, Discharge to Land, Land Use - Lake/Riverbed, Land Disturbance, Land Use - Vegetation Clearance		
Brief description of proposed activity		Construction & use of a shared trail from Makorori (in the South) round to Opotiki (in the North of the East Coast)		
Position on application			oppose	











I want the government and councils to keep their hands off what's not theirs they have enough stollen land people up the coast pay their taxes and get shit on look at the roads can't even fix thm and you Wana help yourself to land I say fuck off yous just want to shit on our people again fix the roads who do yous think yous are yous Wana spend money on a stupid track to exploit our nature but won't fix the fucken roads.. as for jobs you would probably hire a bunch of immigrants.. I just reckon fuck off!

The reasons for making my submission are (briefly describe the reasons for your views:

Because you mongrels Wana steal more land

I wish the Commissioner Panel to make the following decision (give details, including the nature of any conditions sought):

Respect that they are greedy cunts and go fix the roads

3. Please indicate:	
I wish to speak at the Hearing in support of my submission	No
Would you consider presenting a joint case with others who have made a similar submission?	Yes

4. Confirmation	
Are you submitting this form on behalf of another person?	No
I confirm that all the above details are correct	TRUE













# Te Ara Tipuna Trail Application

Under Section 96 of the Resource Management Act 1991.

All information provided in your submission is available to the public (on request).

Submissions must be lodged before 5pm Friday 7 February 2025.

You can email your submission to: notifiedRC@gdc.govt.nz

LODGING INFORMATION			
Reference Number		RCS250125859	
	Submitted on	2025-01-17T11:02:31.0940196+13:00	

1. PERSON MAKING SUBMISSION				
Name in full	Swinton		Piatarihi	
	Surname		First Name	
10156 State High	10156 State Highway 35, RD 3, Opotiki 3199			
Address	Address			
0492263007				
Mobile	Mobile Other phone			
piaswinton@icloud.com				
Email address				

2. SUBMISSION ON				
Application Number	Gisborne District Council: LU-2023-112074-00; DL-2023-112075-00; LR-2023-112076-00; LL-2023-112077-00; LV-2023-112078-00  Bay of Plenty Regional Council: RM23-0508-AP  Ōpōtiki District Council: RC2024-04			
Name of Applicant	Te Ara Tipuna Trail Charitable Trust			
Type of Resource Consent applied for		Land Use, Discharge to Land, Land Use - Lake/Riverbed, Land Disturbance, Land Use - Vegetation Clearance		
Brief description of proposed activity		Construction & use of a shared trail from Makorori (in the South) round to Opotiki (in the North of the East Coast)		
Position on application	٦		oppose	











I oppose Stage 1 of Te Ara Tipuna Trail.

The reasons for making my submission are (briefly describe the reasons for your views:

I Oppose to the application as a whole, several points of concern are 1. Property Right. 2. Environmental impact.

3. Trampling of my community's mana.

I wish the Commissioner Panel to make the following decision (give details, including the nature of any conditions sought):

Terminate Te Ara Tipuna Trail Immediately

3. Please indicate:	
I wish to speak at the Hearing in support of my submission	No
Would you consider presenting a joint case with others who have made a similar submission?	No

4. Confirmation	
Are you submitting this form on behalf of another person?	No
I confirm that all the above details are correct	TRUE















# Te Ara Tipuna Trail Application

Under Section 96 of the Resource Management Act 1991.

All information provided in your submission is available to the public (on request).

Submissions must be lodged before 5pm Friday 7 February 2025.

You can email your submission to: notifiedRC@gdc.govt.nz

LODGING INFORMATION		
	Reference Number	RCS250125939
	Submitted on	2025-01-17T11:14:24.4845939+13:00

1. PERSON MAKING SUBMISSION			
Name in full	Klein Ovink		David
	Surname		First Name
35A Salonika Street, Whakatane 3120			
Address			
0278442791			
Mobile Other phone			
David.Klein.Ovink@gmail.com			
Email address			

2. SUBMISSION O	N		
Application Number	Gisborne District Council: LU-2023-112074-00; DL-2023-112075-00; LR-2023-112076-00; LL-2023-112077-00; LV-2023-112078-00  Bay of Plenty Regional Council: RM23-0508-AP  Ōpōtiki District Council: RC2024-04		
Name of Applicant	Te Ara Tipuna Trail Charitable Trust		
Type of Resource Consent applied for Land Use, Discharge to Land, Land Use - Lake/River Disturbance, Land Use - Vegetation Clearance			
Brief description of proposed activity		Construction & use of a shared trail from Makorori (in the South) round to Opotiki (in the North of the East Coast)	
Position on application support		support	











All

The reasons for making my submission are (briefly describe the reasons for your views:

I support the application as I have an interest in walking it myself. I believe it will boost my connection to the whenua, increase local tourism in the area, and promote environmental & ecological awareness.

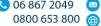
I wish the Commissioner Panel to make the following decision (give details, including the nature of any conditions sought):

Grant consent for the applications.

3. Please indicate:	
I wish to speak at the Hearing in support of my submission	No
Would you consider presenting a joint case with others who have made a similar submission?	No

4. Confirmation	
Are you submitting this form on behalf of another person?	No
I confirm that all the above details are correct	TRUE















# Te Ara Tipuna Trail Application

Under Section 96 of the Resource Management Act 1991.

All information provided in your submission is available to the public (on request).

Submissions must be lodged before 5pm Friday 7 February 2025.

You can email your submission to: notifiedRC@gdc.govt.nz

LODGING INFORMATION		
Reference Number		RCS250126015
	Submitted on	2025-01-17T11:31:42.1982523+13:00

1. PERSON MAKING SUBMISSION			
Name in full	Komene-Rurehe		Hautai
	Surname		First Name
9688 State Highway 35, RD 3, Opotiki 3199			
Address			
02108796457			
Mobile Other phone			
rurehe.komene@yahoo.co.nz			
Email address			

2. SUBMISSION O	N		
Application Number	Gisborne District Council: LU-2023-112074-00; DL-2023-112075-00; LR-2023-112076-00; LL-2023-112077-00; LV-2023-112078-00 Bay of Plenty Regional Council: RM23-0508-AP  Ōpōtiki District Council: RC2024-04		
Name of Applicant	Te Ara Tipuna Trail Charitable Trust		
Type of Resource Consent applied for Land Use, Discharge to Land, Land Use - Lake/River Disturbance, Land Use - Vegetation Clearance			
Brief description of proposed activity		Construction & use of a shared trail from Makorori (in the South) round to Opotiki (in the North of the East Coast)	
Position on application oppose		oppose	











I oppose stage 1 of Te Ara Tipuna Trail

The reasons for making my submission are (briefly describe the reasons for your views:

I oppose as I am tangata whenua in Te Whanau-A-Apanui.

I will directly face complications due to the Te Ara Tipuna Trail, this concerns me based off the fact Trail will open to the public who are non-iwi member who may not value our land as much as our community, huge possibility being littering also lack of public toilets may result to public defecation as their will be further refusal of consent to put ablution blocks on our land.

I wish the Commissioner Panel to make the following decision (give details, including the nature of any conditions sought):

Terminate Te Ara Tipuna Trail Immediately.

3. Please indicate:	
I wish to speak at the Hearing in support of my submission	No
Would you consider presenting a joint case with others who have made a similar submission?	No

4. Confirmation	
Are you submitting this form on behalf of another person?	No
I confirm that all the above details are correct	TRUE













# Te Ara Tipuna Trail Application

Under Section 96 of the Resource Management Act 1991.

All information provided in your submission is available to the public (on request).

Submissions must be lodged before 5pm Friday 7 February 2025.

You can email your submission to: notifiedRC@gdc.govt.nz

LODGING INFORMATION			
Reference Number		RCS250126039	
	Submitted on	2025-01-17T11:38:59.0396577+13:00	

1. PERSON MAKING SUBMISSION			
Name in full	Rurehe		Joseph
	Surname		First Name
9688 State Highway 35, RD 3, Opotiki 3199			
Address			
02108970487			
Mobile (		Other phone	
j.rurehe@yahoo.c	j.rurehe@yahoo.com		
Email address			

2. SUBMISSION ON			
Application Number	Gisborne District Council: LU-2023-112074-00; DL-2023-112075-00; LR-2023-112076-00; LL-2023-112077-00; LV-2023-112078-00  Bay of Plenty Regional Council: RM23-0508-AP  Ōpōtiki District Council: RC2024-04		
Name of Applicant	Te Ara Tipuna Trail Charitable Trust		
Type of Resource Cons	Disturbance, Land Use - Vegetation Clearance		
Brief description of pro			`
Position on application	oppose		











I oppose Stage 1 of Te Ara Tipuna Trail

The reasons for making my submission are (briefly describe the reasons for your views:

i oppose as I directly face complications due to the Te Ara Tipuna Trail, safety will be impaired by elderly members of my community as Te Ara Trail will run along many driveways and sections too close to their houses, it is overall a breach of landowner rights.

I wish the Commissioner Panel to make the following decision (give details, including the nature of any conditions sought):

Terminate Te Ara Tipuna Trail immediately.

3. Please indicate:			
I wish to speak at the Hearing in support of my submission	No		
Would you consider presenting a joint case with others who have made a similar submission?	No		

4. Confirmation	
Are you submitting this form on behalf of another person?	No
I confirm that all the above details are correct	TRUE















# Te Ara Tipuna Trail Application

Under Section 96 of the Resource Management Act 1991.

All information provided in your submission is available to the public (on request).

Submissions must be lodged before 5pm Friday 7 February 2025.

You can email your submission to: notifiedRC@gdc.govt.nz

LODGING INFORMATION			
Reference Number		RCS250126056	
	Submitted on	2025-01-17T11:46:36.3757786+13:00	

1. PERSON MAKING SUBMISSION			
Name in full	Raihania		Wiremu Haranga Rimitiriu
	Surname		First Name
PO Box 409, Tolaga Bay 4046			
Address	Address		
0226838429			
Mobile Other phone			ne
wiremu_raihania@	wiremu_raihania@windowslive.com		
Email address			

2. SUBMISSION ON			
Application Number	Gisborne District Council: LU-2023-112074-00; DL-2023-112075-00; LR-2023-112076-00; LL-2023-112077-00; LV-2023-112078-00  Bay of Plenty Regional Council: RM23-0508-AP  Ōpōtiki District Council: RC2024-04		
Name of Applicant	Te Ara Tipuna Trail Charitable Trust		
Type of Resource Cons	ent applied for Land Use, Discharge to Land, Land Use - Lak Disturbance, Land Use - Vegetation Clearance		
Brief description of pro	posed activity	Construction & use of a shared trail from Makorori (in the South) round to Opotiki (in the North of the East Coast)	
Position on application	oppose		











Any and all parts that cross over private and Maori owned land.

The reasons for making my submission are (briefly describe the reasons for your views:

As a resident of the area I wish to verbalise my voice against this proposal. This proposal wishes to help the people by building walkways instead of homes. Giving consent to this is a waste of money and time. Walkways have already been built here in Tolaga without persons using them. Further more:

- 1) The proposal still insists on using hazardous areas to place their trail in some instances. Public safety needs to be called into question even if it is only a small crossing safety needs to come first. It also plans to shift tracks a small distance away from other hazardous areas, believing that they may not be affected within 50 years. No one predicted the land shift in the Mangahauini valley and yet here we have a landscape forever changed. A simple shift in the track does not fully insure the safety of track goers.
- 2) The environmental effects of this track have been stated, however consent is still being asked for where negative implications will affect the sites ecological value. Any and all negative effects to the lands ecological value needs to declined. Even the use of sand dunes as this is not only a habitat for wildlife but a barrier that protects the land. Tracks in themselves will negatively impact the land as the walking trail will kill plants and fauna being treaded over. Not to mention a passport policy will not prevent anything ie littering acts that are unsafe on this track.
- 3) The Economic advantages of this track are short lived and will really only benefit a select few.

I wish the Commissioner Panel to make the following decision (give details, including the nature of any conditions sought):

Throw out this consent

3. Please indicate:	
I wish to speak at the Hearing in support of my submission	No
Would you consider presenting a joint case with others who have made a similar submission?	No

4. Confirmation	
Are you submitting this form on behalf of another person?	No
I confirm that all the above details are correct	TRUE















# Te Ara Tipuna Trail Application

Under Section 96 of the Resource Management Act 1991.

All information provided in your submission is available to the public (on request).

Submissions must be lodged before 5pm Friday 7 February 2025.

You can email your submission to: notifiedRC@gdc.govt.nz

LODGING INFORMATION			
Reference Number		RCS250126302	
	Submitted on	2025-01-17T13:04:05.3398779+13:00	

1. PERSON MAKING SUBMISSION			
Name in full	Te Moana		Anahera
	Surname		First Name
6940 State Highway 35, RD 3, Opotiki 3199			
Address	Address		
02-108885041		0210 888 5041	
Mobile Of		Other phone	
anaheraleahdonna@gmail.com			
Email address			

2. SUBMISSION ON			
Application Number	Gisborne District Council: LU-2023-112074-00; DL-2023-112075-00; LR-2023-112076-00; LL-2023-112077-00; LV-2023-112078-00  Bay of Plenty Regional Council: RM23-0508-AP  Ōpōtiki District Council: RC2024-04		
Name of Applicant	Te Ara Tipuna Trail Charitable Trust		
Type of Resource Consent applied for		Land Use, Discharge to Land, Land Disturbance, Land Use - Vegetation	
Brief description of proposed activity		Construction & use of a shared tr South) round to Opotiki (in the Nor	`
Position on application			oppose











I oppose stage 1 of Te Ara Tīpuna Trail.

The reasons for making my submission are (briefly describe the reasons for your views:

- 1. Environmental impact
- 2. Property Rights
- 3. Safety Concerns
- 4. Maintenance and liability
- 5. Community impact
- 6.Asthetic Value
- 7. Cultural insensitivity's.

I wish the Commissioner Panel to make the following decision (give details, including the nature of any conditions sought):

Terminate Te Ara Tīpuna Trail immediately.

3. Please indicate:		
I wish to speak at the Hearing in support of my submission	No	
Would you consider presenting a joint case with others who have made a similar submission?	No	

4. Confirmation	
Are you submitting this form on behalf of another person?	No
I confirm that all the above details are correct	TRUE















# Te Ara Tipuna Trail Application

Under Section 96 of the Resource Management Act 1991.

All information provided in your submission is available to the public (on request).

Submissions must be lodged before 5pm Friday 7 February 2025.

You can email your submission to: notifiedRC@gdc.govt.nz

LODGING INFORMATION	
Reference Number	RCS250127010
Submitted on	2025-01-17T17:28:49.9594654+13:00

1. PERSON MAKING SUBMISSION				
Name in full	Kake		Trent	
	Surname		First Name	
2090 Whangara Road, RD 3, Gisborne 4073				
Address				
020 4132 5012				
Mobile Other phone				
Calbil6529@gmail.com				
Email address				

2. SUBMISSION ON			
Application Number	Gisborne District Council: LU-2023-112074-00; DL-2023-112075-00; LR-2023-112076-00; LL-2023-112077-00; LV-2023-112078-00 Bay of Plenty Regional Council: RM23-0508-AP  Ōpōtiki District Council: RC2024-04		
Name of Applicant	Te Ara Tipuna Trail Charitable Trust		
Type of Resource Consent applied for		Land Use, Discharge to Land, Land Disturbance, Land Use - Vegetation	•
Brief description of proposed activity		Construction & use of a shared tr South) round to Opotiki (in the Nort	`
Position on application	٦		oppose











I strongly disagree with the proposed 500km walkway from Gisborne to Opotiki by te ara tipuna.

The reasons for making my submission are (briefly describe the reasons for your views:

I strongly disagree because the planned route goes straight through the private maori-owned farm I have lived on for many years. This trail follows private diving access that I have ensured is plentiful over the years by limiting access and times to allow kai gathering. This walkway would allow access to private owned beaches, opening diving opportunities which would ultimately lead to our Moana being raped of its kai. Not to mention the "farm road" they want to use is heavily used for relocating stock all year around. This would create many hazards for walkers and the livestock. Also the diseases that walkers would bring in on their shoes would harm our beautiful whenua eventually harming and sickening our livestock that supply McDonalds. This route also goes straight over historic sites in whangara where our Tipuna are buried, which i strongly do NOT agree with and will not allow

I wish the Commissioner Panel to make the following decision (give details, including the nature of any conditions sought):

Scrap the idea of using private owned areas. There are too many hazards and risks just around the corner if this is allowed and passed. Instead think of maybe widening the road allowing space for a walkway that follows the SH35, or better yet, leave our beautiful untouched whenua, UNTOUCHED.

3. Please indicate:	
I wish to speak at the Hearing in support of my submission	No
Would you consider presenting a joint case with others who have made a similar submission?	No

4. Confirmation		
Are you submitting this form on behalf of another person?	No	
I confirm that all the above details are correct	TRUE	















# Te Ara Tipuna Trail Application

Under Section 96 of the Resource Management Act 1991.

All information provided in your submission is available to the public (on request).

Submissions must be lodged before 5pm Friday 7 February 2025.

You can email your submission to: notifiedRC@gdc.govt.nz

LODGING INFORMATION	
Reference Number	RCS250127104
Submitted on	2025-01-17T19:04:55.5804375+13:00

1. PERSON MAKING SUBMISSION				
Name in full	Gage		Kearn Herewini	
	Surname		First Name	
98 Waratah Circuit, Greenbank, Brisbane 4124				
Address				
0428402480				
Mobile Other phone				
kearngage23@gmail.com				
Email address				

2. SUBMISSION ON			
Application Number	Gisborne District Council: LU-2023-112074-00; DL-2023-112075-00; LR-2023-112076-00; LL-2023-112077-00; LV-2023-112078-00  Bay of Plenty Regional Council: RM23-0508-AP  Ōpōtiki District Council: RC2024-04		
Name of Applicant	Te Ara Tipuna Trail Charitable Trust		
Type of Resource Consent applied for		Land Use, Discharge to Land, Land Disturbance, Land Use - Vegetation	
Brief description of proposed activity		Construction & use of a shared tr South) round to Opotiki (in the Nor	`
Position on application			oppose











I oppose stage 1 of Te Ara Tipuna Trail

The reasons for making my submission are (briefly describe the reasons for your views:

Several valid concerns:

- 1. Environmental Impact
- 2. Property Rights
- 3. Safety Concerns
- 4. Maintenance and liability
- 5. Community impact
- 6. Aesthetic Value
- 7. Cultural insensitivities

I wish the Commissioner Panel to make the following decision (give details, including the nature of any conditions sought):

Terminate Te Ara Tipuna Trail immediately

3. Please indicate:		
I wish to speak at the Hearing in support of my submission	No	
Would you consider presenting a joint case with others who have made a similar submission?	No	

4. Confirmation	
Are you submitting this form on behalf of another person?	No
I confirm that all the above details are correct	TRUE















# Te Ara Tipuna Trail Application

Under Section 96 of the Resource Management Act 1991.

All information provided in your submission is available to the public (on request).

Submissions must be lodged before 5pm Friday 7 February 2025.

You can email your submission to: notifiedRC@gdc.govt.nz

LODGING INFORMATION		
	Reference Number	RCS250127110
	Submitted on	2025-01-17T19:16:04.1511751+13:00

1. PERSON	ON MAKING SUBMISSION			
Name in full	Karekar		Queenie	
	Surname		First Name	
238 River Road, I	Kawerau 3127			
Address				
	027		8899	
Mobile		Other phone		
queeniekarekare@	queeniekarekare@gmail.com			
Email address				

2. SUBMISSION ON			
Application Number	Gisborne District Council: LU-2023-112074-00; DL-2023-112075-00; LR-2023-112076-00; LL-2023-112077-00; LV-2023-112078-00  Bay of Plenty Regional Council: RM23-0508-AP  Ōpōtiki District Council: RC2024-04		
Name of Applicant	Te Ara Tipuna Trail Charitable Trust		
Type of Resource Cons	Land Use, Discharge to Land, Land Use - Lake/Riverbed, Land Disturbance, Land Use - Vegetation Clearance		
Brief description of proposed activity		Construction & use of a shared trail from Makorori (in the South) round to Opotiki (in the North of the East Coast)	
Position on application	١		oppose











Clearly state which parts of the application you support or oppose or wish to have amended: The reasons for making my submission are (briefly describe the reasons for your views: I wish the Commissioner Panel to make the following decision (give details, including the nature of any conditions sought):

3. Please indicate:			
I wish to speak at the Hearing in support of my submission	No		
Would you consider presenting a joint case with others who have made a similar submission?	No		

4. Confirmation		
Are you submitting this form on behalf of another person?	No	
I confirm that all the above details are correct	TRUE	















## Te Ara Tipuna Trail Application

Under Section 96 of the Resource Management Act 1991.

All information provided in your submission is available to the public (on request).

Submissions must be lodged before 5pm Friday 7 February 2025.

You can email your submission to: notifiedRC@gdc.govt.nz

LODGING INFORMATION			
	Reference Number	RCS250127112	
Submitted on		2025-01-17T19:16:32.5721099+13:00	

1. PERSON MAKING SUBMISSION				
Name in full	Gage		David Leigh	
	Surname		First Name	
98 Waratah Circui	cuit, Greenbank, Brisbane Australia 4124			
Address				
Mobile	Mobile Other phone			
davidleigh85@ho	davidleigh85@hotmail.com			
Email address				

2. SUBMISSION O	2. SUBMISSION ON		
Application Number	Gisborne District Council: LU-2023-112074-00; DL-2023-112075-00; LR-2023-112076-00; LL-2023-112077-00; LV-2023-112078-00  Bay of Plenty Regional Council: RM23-0508-AP  Ōpōtiki District Council: RC2024-04		
Name of Applicant	Te Ara Tipuna Trail Charitable Trust		
Type of Resource Cons	Disturbance, Land Use - Vegetation Clearance  Construction & use of a shared trail from Makorori (in the South) round to Opotiki (in the North of the East Coast)		
Brief description of pro			`
Position on application			











I oppose Stage 1 of Te Ara Tipuna Trail

The reasons for making my submission are (briefly describe the reasons for your views:

Serval valid concerns:

- 1. Environmental Impact
- 2. Property Rights
- 3. Safety Concerns
- 4. Maintenance and Liability
- 5. Community impact
- 6. Aesthetic value
- 7. Cultural insensitivities

I wish the Commissioner Panel to make the following decision (give details, including the nature of any conditions sought):

Terminate Te Ara Tipuna Trail immediately

3. Please indicate:			
I wish to speak at the Hearing in support of my submission	No		
Would you consider presenting a joint case with others who have made a similar submission?	No		

4. Confirmation	
Are you submitting this form on behalf of another person?	No
I confirm that all the above details are correct	TRUE















## Te Ara Tipuna Trail Application

Under Section 96 of the Resource Management Act 1991.

All information provided in your submission is available to the public (on request).

Submissions must be lodged before 5pm Friday 7 February 2025.

You can email your submission to: notifiedRC@gdc.govt.nz

LODGING INFORMATION			
Reference Number		RCS250127122	
Submitted on		2025-01-17T19:33:28.6999283+13:00	

1. PERSON MAKING SUBMISSION			
Name in full	Gardner Walker		Rose
	Surname		First Name
34 Taylor Road, N	Taylor Road, Mangere Bridge, Auckland 2022		
Address			
0272793501			
Mobile	Mobile Other phone		
Saharaleez2010@gmail.com			
Email address	nail address		

2. SUBMISSION ON			
Application Number	Gisborne District Council: LU-2023-112074-00; DL-2023-112075-00; LR-2023-112076-00; LL-2023-112077-00; LV-2023-112078-00  Bay of Plenty Regional Council: RM23-0508-AP  Ōpōtiki District Council: RC2024-04		
Name of Applicant	Te Ara Tipuna Trail Charitable Trust		
Type of Resource Cons	Disturbance, Land Use - Vegetation Clearance  Construction & use of a shared trail from Makorori (in the South) round to Opotiki (in the North of the East Coast)		
Brief description of pro			`
Position on application			











The proposed 500km walking track through our whenua appears to primarily benefit a single family, who make up over 50% of the trust. While tourism has potential, our community has far more pressing priorities, such as improving schooling, housing, and healthcare. Additionally, we lack the infrastructure to manage the anticipated influx of tourists to the coast. It is crucial to focus on empowering locals to generate income directly, rather than consolidating opportunities under a single trust. Sustainable development should prioritize the broader community's needs and long-term benefits."

The reasons for making my submission are (briefly describe the reasons for your views:

There is already a road

I wish the Commissioner Panel to make the following decision (give details, including the nature of any conditions sought):

Not to give consent!!

3. Please indicate:			
I wish to speak at the Hearing in support of my submission	No		
Would you consider presenting a joint case with others who have made a similar submission?	Yes		

4. Confirmation	
Are you submitting this form on behalf of another person?	No
I confirm that all the above details are correct	TRUE















## Te Ara Tipuna Trail Application

Under Section 96 of the Resource Management Act 1991.

All information provided in your submission is available to the public (on request).

Submissions must be lodged before 5pm Friday 7 February 2025.

You can email your submission to: notifiedRC@gdc.govt.nz

LODGING INFORMATION			
	Reference Number	RCS250127144	
Submitted on		2025-01-17T20:05:16.4025477+13:00	

1. PERSON MAKING SUBMISSION			
Name in full	Edmonds		Tania
	Surname		First Name
6 McPhail Street,	Birkdale, Auckland 0626		
Address			
0211419552			
Mobile	Other phone		
taniamedmonds@gmail.com			
Email address			

2. SUBMISSION O	N		
Application Number	Gisborne District Council: LU-2023-112074-00; DL-2023-112075-00; LR-2023-112076-00; LL-2023-112077-00; LV-2023-112078-00  Bay of Plenty Regional Council: RM23-0508-AP  Ōpōtiki District Council: RC2024-04		
Name of Applicant	Te Ara Tipuna Trail Charitable Trust		
Type of Resource Consent applied for		Land Use, Discharge to Land, Land Disturbance, Land Use - Vegetation	
Brief description of pro	posed activity	Construction & use of a shared trail from Makorori (in the South) round to Opotiki (in the North of the East Coast)	
Position on application	٦		oppose











I oppose stage 1 of Te Ara Tipuna Trail happening.

The reasons for making my submission are (briefly describe the reasons for your views:

My concerns include the negative environmental impact, the land-owners property rights, community safety concerns, maintenance and liability, the negative community impact, the negative aesthetic impact, and cultural insensitivities.

I wish the Commissioner Panel to make the following decision (give details, including the nature of any conditions sought):

To terminate Te Ara Tipuna Trail immediately.

3. Please indicate:		
I wish to speak at the Hearing in support of my submission	No	
Would you consider presenting a joint case with others who have made a similar submission?	No	

4. Confirmation		
Are you submitting this form on behalf of another person?	No	
I confirm that all the above details are correct	TRUE	















## Te Ara Tipuna Trail Application

Under Section 96 of the Resource Management Act 1991.

All information provided in your submission is available to the public (on request).

Submissions must be lodged before 5pm Friday 7 February 2025.

You can email your submission to: notifiedRC@gdc.govt.nz

LODGING INFORMATION		
	Reference Number	RCS250127162
	Submitted on	2025-01-17T20:43:39.0010497+13:00

1. PERSON MAKING SUBMISSION				
Name in full	Ngamoki		Pikimaunga	
	Surname		First Name	
75 Helvetia Road	5 Helvetia Road, Pukekohe 2120			
Address				
0274297884	0274297884			
Mobile	Other phone			
pikingamoki@gmail.com				
Email address				

2. SUBMISSION O	N		
Application Number	Gisborne District Council: LU-2023-112074-00; DL-2023-112075-00; LR-2023-112076-00; LL-2023-112077-00; LV-2023-112078-00  Bay of Plenty Regional Council: RM23-0508-AP  Ōpōtiki District Council: RC2024-04		
Name of Applicant	Te Ara Tipuna Trail Charitable Trust		
Type of Resource Consent applied for		Land Use, Discharge to Land, Land Disturbance, Land Use - Vegetation	
Brief description of pro	posed activity	Construction & use of a shared trail from Makorori (in the South) round to Opotiki (in the North of the East Coast)	
Position on application	٦		oppose











I oppose people walking through my whenua

The reasons for making my submission are (briefly describe the reasons for your views:

Because I own it and I decide

I wish the Commissioner Panel to make the following decision (give details, including the nature of any conditions sought):

3. Please indicate:		
I wish to speak at the Hearing in support of my submission	No	
Would you consider presenting a joint case with others who have made a similar submission?	No	

4. Confirmation		
Are you submitting this form on behalf of another person?	No	
I confirm that all the above details are correct	TRUE	















## Te Ara Tipuna Trail Application

Under Section 96 of the Resource Management Act 1991.

All information provided in your submission is available to the public (on request).

Submissions must be lodged before 5pm Friday 7 February 2025.

You can email your submission to: notifiedRC@gdc.govt.nz

LODGING INFORMATION		
	Reference Number	RCS250127385
	Submitted on	2025-01-18T09:31:23.2067594+13:00

1. PERSON MAKING SUBMISSION			
Name in full	Richmond		Honor
	Surname		First Name
117 Old Wairoa Road, Papakura 2110			
Address			
		021164	5218
Mobile Other phone		ne	
honorrichmond@gmail.com			
Email address			

2. SUBMISSION O	N		
Application Number	Gisborne District Council: LU-2023-112074-00; DL-2023-112075-00; LR-2023-112076-00; LL-2023-112077-00; LV-2023-112078-00  Bay of Plenty Regional Council: RM23-0508-AP  Ōpōtiki District Council: RC2024-04		
Name of Applicant	Te Ara Tipuna Trail Charitable Trust		
Type of Resource Consent applied for		Land Use, Discharge to Land, Land Disturbance, Land Use - Vegetation	
Brief description of pro	posed activity	Construction & use of a shared trail from Makorori (in the South) round to Opotiki (in the North of the East Coast)	
Position on application	٦		oppose











The area in Waihau Bay. All of waihau bay!! I do not support this application and you should withdraw the application from moving forward

The reasons for making my submission are (briefly describe the reasons for your views:

Reason being, this applications threatens māori private whenua, this was no put before any of the land owners. The master plan seen here was created by people who do not hold authority over other people's whenua. To make such decisions and threat to our land is a colonized whakaaro. This will not benefit land owners so we do NOT agree for this trail to be passed. OUR WHENUA OUR CHOICE. as a māori beneficiary to the whenua in threat and as a responsible trustee of our ahu whenua trust I do not support this application.

I wish the Commissioner Panel to make the following decision (give details, including the nature of any conditions sought):

I wish the gisborne council make NO decisions on whenua that belong to Māori weather is sole owned or in a trust. The Gisborne Council holds no authority to make these decisions, AGAIN I DONT SUPPORT THIS APPLICATION. I AM WRITTING TO OPPOSE THIS APPLICATION. He Uri tēnei o John Hone Retimana. He wouldn't agree and neither do we.

3. Please indicate:	
I wish to speak at the Hearing in support of my submission	No
Would you consider presenting a joint case with others who have made a similar submission?	No

4. Confirmation	
Are you submitting this form on behalf of another person?	No
I confirm that all the above details are correct	TRUE















## Te Ara Tipuna Trail Application

Under Section 96 of the Resource Management Act 1991.

All information provided in your submission is available to the public (on request).

Submissions must be lodged before 5pm Friday 7 February 2025.

You can email your submission to: notifiedRC@gdc.govt.nz

LODGING INFORMATION	
Reference Number	RCS250127489
Submitted on	2025-01-18T11:34:57.793129+13:00

1. PERSON MAKING SUBMISSION			
Name in full	Ngamoki		Billee-bayne
	Surname		First Name
129 Bridge Street, Opotiki 3122			
Address			
02108825412 0211037645			
Mobile Other phone			
Ngamokibillee29@gmail.com			
Email address			

2. SUBMISSION ON			
Application Number	Gisborne District Council: LU-2023-112074-00; DL-2023-112075-00; LR-2023-112076-00; LL-2023-112077-00; LV-2023-112078-00  Bay of Plenty Regional Council: RM23-0508-AP  Ōpōtiki District Council: RC2024-04		
Name of Applicant	Te Ara Tipuna Trail Charitable Trust		
Type of Resource Consent applied for		Land Use, Discharge to Land, Land Disturbance, Land Use - Vegetation	
Brief description of proposed activity		Construction & use of a shared tr South) round to Opotiki (in the Nor	`
Position on application			oppose











I do not agree or will support the proposed walkway around the east coast

The reasons for making my submission are (briefly describe the reasons for your views:

Because I do not want strangers on our land

I wish the Commissioner Panel to make the following decision (give details, including the nature of any conditions sought):

3. Please indicate:		
I wish to speak at the Hearing in support of my submission	No	
Would you consider presenting a joint case with others who have made a similar submission?	No	

4. Confirmation	
Are you submitting this form on behalf of another person?	No
I confirm that all the above details are correct	TRUE















## Te Ara Tipuna Trail Application

Under Section 96 of the Resource Management Act 1991.

All information provided in your submission is available to the public (on request).

Submissions must be lodged before 5pm Friday 7 February 2025.

You can email your submission to: notifiedRC@gdc.govt.nz

LODGING INFORMATION		
	Reference Number	RCS250127597
	Submitted on	2025-01-18T13:56:56.4663323+13:00

1. PERSON MAKING SUBMISSION			
Name in full	Miringaorangi		Terry Clive
	Surname		First Name
Unit 2, 75 Quinns Road, Shirley, Christchurch 8013			
Address			
0210798191 0210798191		8191	
Mobile Other phone		ne	
terrybarnett371@yahoo.com			
Email address			

2. SUBMISSION ON			
Application Number	Gisborne District Council: LU-2023-112074-00; DL-2023-112075-00; LR-2023-112076-00; LL-2023-112077-00; LV-2023-112078-00  Bay of Plenty Regional Council: RM23-0508-AP  Ōpōtiki District Council: RC2024-04		
Name of Applicant	Te Ara Tipuna Trail Charitable Trust		
Type of Resource Consent applied for		Land Use, Discharge to Land, Land Disturbance, Land Use - Vegetation	
Brief description of proposed activity		Construction & use of a shared tr South) round to Opotiki (in the Nor	`
Position on application			oppose











I oppose this consent application by Te ara Tipuna charitable trust entirely.

The reasons for making my submission are (briefly describe the reasons for your views:

I do not believe Te ara tipuna charitable trust have the best interests of Nga Hapū O Ngati Porou at Heart. Consultation with a few here and there does not mean you have the go ahead. When Whanau express their concerns and want answers hui is shut down with waiata silencing those concerns. Te ara tipuna charitable trust have questions that need to be answered instead of belittling Whanau They need to allow concerns to be Aired without Fear of being retaliated against.

If te ara tipuna Charitable trust consulted with all Marae along the East Coast I am certain they would have been opposed. We have kaitiaki who have always protected and watched over our Taonga and we need to listen when they alert us to the Danger this proposal could put us in if allowed to proceed.

For these Reasons I ask the Gisborne District Council to reject Te ara tipuna charitable trust's application for their walkway/Trail. I am a landowner I belong to marae Hapū Iwi Ahi Kaa and I will only move forward when our marae Hapū, Iwi Ahi Kaa are consulted with respectfully and properly.

I wish the Commissioner Panel to make the following decision (give details, including the nature of any conditions sought):

Reject the Application by te ara tipuna charitable trust for their walkway trail.

3. Please indicate:	
I wish to speak at the Hearing in support of my submission	No
Would you consider presenting a joint case with others who have made a similar submission?	No

4. Confirmation	
Are you submitting this form on behalf of another person?	No
I confirm that all the above details are correct	TRUE















## Te Ara Tipuna Trail Application

Under Section 96 of the Resource Management Act 1991.

All information provided in your submission is available to the public (on request).

Submissions must be lodged before 5pm Friday 7 February 2025.

You can email your submission to: notifiedRC@gdc.govt.nz

LODGING INFORMATION		
	Reference Number	RCS250127729
	Submitted on	2025-01-18T17:11:10.9058966+13:00

1. PERSON MAKING SUBMISSION			
Name in full	Hovell		Ruka
	Surname		First Name
17 College Road South, Ruatoria 4032			
Address			
02108216946			
Mobile Other phone			
omg.keelan@gmail.com			
Email address			

2. SUBMISSION ON			
Application Number	Gisborne District Council: LU-2023-112074-00; DL-2023-112075-00; LR-2023-112076-00; LL-2023-112077-00; LV-2023-112078-00  Bay of Plenty Regional Council: RM23-0508-AP  Ōpōtiki District Council: RC2024-04		
Name of Applicant	Te Ara Tipuna Trail Charitable Trust		
Type of Resource Consent applied for		Land Use, Discharge to Land, Land Disturbance, Land Use - Vegetation	
Brief description of proposed activity		Construction & use of a shared tr South) round to Opotiki (in the Nor	`
Position on application			oppose











### NO ACCESS FOR WALK WAY

The reasons for making my submission are (briefly describe the reasons for your views:
1. Heritage and Archaeological Concerns (Heritage and Archaeological Assessment &
Historic Heritage Management Plan)
☐ Unrecorded Sites at Risk: Not all wāhi tapu and heritage sites are fully recorded, and
hidden sites could be disturbed.
Concern: Without detailed surveys, digging or construction could harm sacred
places or urupā (burial grounds).
Red and Yellow Zones: The trail crosses high-risk areas where known or likely
archaeological sites exist. These areas require specific management.
Concern: Whānau worry about damage to historic sites without strong
protections during construction.
Cultural Monitoring: Conditions require cultural monitors during work, but whānau
may want more clarity on their role.
Concern: Whānau need confidence that their cultural voices will be prioritized
on the ground.
2. Cultural Impact Concerns (Cultural Impact Assessment)
☐ Limited Detail: The report takes a high-level approach and doesn't fully address
impacts to specific sites or hapū.
o Concern: Whānau may feel their history and cultural values have not been
fully considered.
☐ Trust in Representation: The authors claim strong local connections, but some
whānau may question whether all voices were heard.
o Concern: Whānau want assurance that local hapū, marae, and iwi
representatives fully endorse the process.
3. Environmental Concerns (Ecological and Heritage Management Reports)
☐ Damage to Ecosystems: Foot traffic, construction, and new public access could harm
native bush, waterways, and wildlife.
o Concern: These changes may affect kai gathering, water quality, and mauri
(life force) of the land.
☐ Lack of Detailed Plans: While mitigation is mentioned, whānau may question how
well these measures will protect sensitive environments.









o Concern: Whānau want clear and enforceable plans to avoid permanent
damage.
4. Recreational and Social Concerns (Social & Recreational Impact Assessments)
☐ Loss of Kai Gathering and Hunting Access: The trail may disrupt traditional areas
for hunting, fishing, and gathering.
o Concern: Whānau may lose access or face competition for these resources
from increased public use.
☐ Health and Safety Risks: Visitors unfamiliar with the whenua may create risks or
wander into unsafe, culturally sensitive areas.
o Concern: Whānau worry about accidents and harm to people and the land.
☐ Increased Foot Traffic: More visitors could cause environmental wear and damage,
such as erosion or rubbish.
o Concern: This could harm both cultural and natural values of the whenua.
5. Consultation and Engagement Concerns (Consultation and Engagement Report)
☐ Gaps in Engagement: The report acknowledges not all groups or individuals have
been consulted.
o Concern: Whānau may feel their input was rushed or incomplete.
☐ Pressure to Endorse: The project has strong institutional backing, but whānau may
feel pressured to agree without full information.
o Concern: Whānau need more time and clarity to make informed decisions.
I wish the Commissioner Panel to make the following decision (give details, including the nature of any conditions sought):
NO WALKWAY

3. Please indicate:		
I wish to speak at the Hearing in support of my submission	No	
Would you consider presenting a joint case with others who have made a similar submission?	No	

4. Confirmation	
Are you submitting this form on behalf of another person?	No
I confirm that all the above details are correct	TRUE







# THIS PAGE HAS BEEN **INTENTIONALLY LEFT BLANK**















## Te Ara Tipuna Trail Application

Under Section 96 of the Resource Management Act 1991.

All information provided in your submission is available to the public (on request).

Submissions must be lodged before 5pm Friday 7 February 2025.

You can email your submission to: notifiedRC@gdc.govt.nz

LODGING INFORMATION			
Reference Number		RCS250127982	
	Submitted on	2025-01-19T09:41:42.6164398+13:00	

1. PERSON MAKING SUBMISSION			
Name in full	Nikau		Nikau
	Surname		First Name
19 Waiomatatini Road, RD 1, Ruatoria 4081			
Address			
0450 567 470		57 470	
Mobile Other phone		ne	
nikau.sollittmackey@gmail.com			
Email address			

2. SUBMISSION ON			
Application Number	Gisborne District Council: LU-2023-112074-00; DL-2023-112075-00; LR-2023-112076-00; LL-2023-112077-00; LV-2023-112078-00  Bay of Plenty Regional Council: RM23-0508-AP  Ōpōtiki District Council: RC2024-04		
Name of Applicant	Te Ara Tipuna Trail Charitable Trust		
Type of Resource Consent applied for		Land Use, Discharge to Land, Land Disturbance, Land Use - Vegetation	
Brief description of proposed activity		Construction & use of a shared tr South) round to Opotiki (in the Nor	`
Position on application			oppose











Want a walk way walk in the road

The reasons for making my submission are (briefly describe the reasons for your views:

To make sure it doesn't go ahead

I wish the Commissioner Panel to make the following decision (give details, including the nature of any conditions sought):

Stop it

3. Please indicate:		
I wish to speak at the Hearing in support of my submission	No	
Would you consider presenting a joint case with others who have made a similar submission?	No	

4. Confirmation		
Are you submitting this form on behalf of another person?		
I confirm that all the above details are correct TRUE		















## Te Ara Tipuna Trail Application

Under Section 96 of the Resource Management Act 1991.

All information provided in your submission is available to the public (on request).

Submissions must be lodged before 5pm Friday 7 February 2025.

You can email your submission to: notifiedRC@gdc.govt.nz

LODGING INFORMATION			
	Reference Number	RCS250128115	
	Submitted on	2025-01-19T12:15:03.7559289+13:00	

1. PERSON MAKING SUBMISSION			
Name in full	MANUKAU		Carol Diana Jocelyn
	Surname		First Name
61A William Jone	61A William Jones Drive, Otangarei, Whangarei 0112		
Address			
02102598435			
Mobile	Mobile Other phone		
businesswahine@outlook.com			
Email address			

2. SUBMISSION ON				
Application Number	Gisborne District Council: LU-2023-112074-00; DL-2023-112075-00; LR-2023-112076-00; LL-2023-112077-00; LV-2023-112078-00 Bay of Plenty Regional Council: RM23-0508-AP  Ōpōtiki District Council: RC2024-04			
Name of Applicant	Te Ara Tipuna Trail Charitable Trust			
71		Land Use, Discharge to Land, Land Disturbance, Land Use - Vegetation		
Brief description of proposed activity  Construction & use of a shared trail from Makor South) round to Opotiki (in the North of the East Co		`		
Position on application	٦		oppose	











I strongly oppose the Te Ara Tipuna resource consent application. My opposition is based on the following aspects:

Cultural and Historical Impact: The application insufficiently addresses the potential disruption and desecration of culturally and historically significant sites, including wāhi tapu and archaeological areas. While the application references mitigating impacts, it lacks robust mechanisms to ensure these sites are respected and preserved. One would be very naive to assume people who use the trails will stick only to the trails.

Environmental and Ecological Concerns: The proposed trail passes through sensitive coastal, wetland, and forested areas. The ecological assessments highlight risks such as vegetation clearance, sedimentation of waterways, and potential disturbance of native species habitats. These risks are not adequately mitigated, especially in areas identified as significant ecological zones.

Insufficient Consultation with Affected Communities: While the application claims engagement with iwi, hapū, and landowners, the scale and impact of this consultation are questionable. Concerns from local communities, including their input on the trail's alignment and cultural narratives, are inadequately reflected in the plans. We are Te Whanau A Apanui, not Ngati Porou. I'm aware they are saying 75% of land is theirs, but I'm also aware that many of their own whanau are not in support of the trails either (reference 3:15:17 Ngati Porou hui a tau 2024).

Infrastructure and Maintenance Concerns: The application underestimates the ongoing costs and challenges of maintaining a 500km trail, particularly in areas prone to erosion, landslides, and coastal hazards. The erection of toileting facilities on our coastlines will not be tolerated. These are our traditional kai gathering areas. The long-term viability and safety for users remain uncertain whether that be of the terrain, other-worldly unrest causation or extremely unhappy whanau from disturbing their quiet enjoyment of their idyllic vista or from nosy tourists veering off track whether on purpose or by accident into dangerous areas on private land.

Economic and Social Risks: While the application promotes economic and recreational benefits, it fails to address potential inequities in who benefits from the development. There is insufficient emphasis on ensuring that local communities are the primary beneficiaries rather than external entities or tourism operators. It is extremely unlikely that Te Whānau-A-Apanui will benefit from this Ngāti Porou project.

#### The reasons for making my submission are (briefly describe the reasons for your views:

I am a mokopuna of Hiria Butler. Our property of TE POITO 3B ML 8954 BLK IV WHANGAPARAOA SD is multiply owned, although on records it sits under the name of Hiria Butler as the owner notified. Hiria Butler and Ken Butler passed away some time ago and the next generation of their children, including my mother rightly have inherited ownership. This property will be encroached upon, and this is unacceptable to our whanau including the mokopuna to follow.

I've been made aware that there was a collective submission on behalf of the hapū from our marae, Maru o Hinemakaho opposing this project sometime ago and on behalf of those of our whānau that opposed the project then and have since passed, I submit that they are also opposed now.

Our parents who are still alive, ourselves, our children and their children swim in our creek, Tauranga te awa. Their safe waterway will be very negatively affected, with an increase of traffic and other construction activities.

The proposed trail, although a paper road in the council records is an illegal road, as this road was the proposed original path for State Highway 35 that was to be confiscated in a not dissimilar way to this application. However, at the time the road was built, the direction in which it was constructed was altered without consent and split Te Poito 3B in half without owners consent. This was told to me directly from my grandfather Kenneth











Butler, husband of Hiria Butler. This property is private land. Therefore, stay out. We have no problem with putting gates up on our property. It is not an easement. #notonemoreacre #Toitu te Tiriti

I wish the Commissioner Panel to make the following decision (give details, including the nature of any conditions sought):

I strongly demand that the Gisborne District Council decline the resource consent applications for Te Ara Tipuna Charitable Trust and terminate Te Ara Tipuna Trail immediately.

Should the Council consider granting the application, I seek the imposition of the following conditions to address the concerns raised:

Exclude our property: Exclude Te Poito 3B and our whanau from the trauma of further land confiscations. We have never stopped the public from walking our beach. We will defend our property from being further encroached upon and from our quiet enjoyment of it being affected. We do not support it proceeding at all.

Cultural Safeguards: Comprehensive cultural impact assessments must be conducted for all sections of the trail. Tangible protections for wāhi tapu, archaeological sites, and areas of cultural significance must be implemented, with oversight by Te Whanau-A-Apanui mana whenua representatives. Ongoing consultation with iwi, hapū, and affected landowners must be documented and transparent, with a mechanism for their concerns to be incorporated into the project. Our whānau in wairua have oversight of this area and in terms of safety of strangers, we are unable to guarantee this when they are not accompanied by one of our own.

Environmental Protections: A robust ecological management plan must be in place to mitigate impacts on sensitive coastal, wetland, and forest ecosystems. Independent ecological monitoring must be conducted preand post-construction, with enforceable measures to remedy any adverse impacts. Vegetation clearance and construction must avoid areas of significant indigenous flora and fauna, and where avoidance is not feasible, replanting programs using native species should be mandatory.

Community Consultation and Engagement: Genuine and ongoing engagement with all affected communities, including full disclosure of potential impacts and opportunities for feedback on trail alignment. Binding agreements with local landowners regarding access and the mitigation of potential disruptions to their lands and livelihoods.

Economic Equity: Specific measures to ensure that economic benefits, such as employment and tourism opportunities, prioritise local communities, especially iwi and hapū, over external entities.

Safety and Maintenance: A detailed maintenance and risk management plan must be developed to address geotechnical hazards, coastal erosion, and user safety. Sufficient funding for trail upkeep and risk mitigation must be secured for each property owner/group/entity, whether owned traditionally or registered through the colonisers system BEFORE construction begins.

Public Access and Amenity: Guarantees that public access to the coastline and other public areas is not reduced or compromised. Trails near private lands must include clear delineations to prevent encroachment or conflicts. Without these conditions, the proposed activity risks causing irreversible harm to cultural heritage, the environment, and the social fabric of affected communities.

3. Please indicate:	
I wish to speak at the Hearing in support of my submission	Yes
Would you consider presenting a joint case with others who have made a similar submission?	Yes











4. Confirmation	
Are you submitting this form on behalf of another person?	No
I confirm that all the above details are correct	TRUE







TE POITO 3B ML 8954 BLK IV WHANGAPARAOA SD

# THIS PAGE HAS BEEN **INTENTIONALLY LEFT BLANK**















## Te Ara Tipuna Trail Application

Under Section 96 of the Resource Management Act 1991.

All information provided in your submission is available to the public (on request).

Submissions must be lodged before 5pm Friday 7 February 2025.

You can email your submission to: notifiedRC@gdc.govt.nz

LODGING INFORMATION			
Reference Number		RCS250128186	
	Submitted on	2025-01-19T13:50:51.2847417+13:00	

1. PERSON MAKING SUBMISSION				
Name in full	McCartney		Eliza	
	Surname		First Name	
42 Philomel Cres	42 Philomel Crescent, Bayswater, Auckland 0622			
Address				
Mobile Other phone				
elizamccartney11@gmail.com				
Email address				

2. SUBMISSION ON				
Application Number	Gisborne District Council: LU-2023-112074-00; DL-2023-112075-00; LR-2023-112076-00; LL-2023-112077-00; LV-2023-112078-00  Bay of Plenty Regional Council: RM23-0508-AP  Ōpōtiki District Council: RC2024-04			
Name of Applicant	Te Ara Tipuna Trail Charitable Trust			
Type of Resource Consent applied for Land Use, Discharge to Land, Lan Disturbance, Land Use - Vegetation				
Brief description of proposed activity  Construction & use of a shared trail from Makorori ( South) round to Opotiki (in the North of the East Coast)		`		
Position on application			support	











I support the full application.

The reasons for making my submission are (briefly describe the reasons for your views:

I believe it is a welcome boost to the East Cape, providing greater connectivity, economic outcomes, cultural awareness, and environmental awareness to a beautiful corner of Aotearoa. The application is appropriately sensitive and respectful to the communities and ecosystems affected. The potential benefits this trail could bring to the people and economy of the East Cape are promising, as has occurred with similar trails in Aotearoa (e.g., the Otago Central Rail Trail).

I wish the Commissioner Panel to make the following decision (give details, including the nature of any conditions sought):

I wish for the Gisborne District Council to approve the application in full.

3. Please indicate:			
I wish to speak at the Hearing in support of my submission	No		
Would you consider presenting a joint case with others who have made a similar submission?	No		

4. Confirmation	
Are you submitting this form on behalf of another person?	No
I confirm that all the above details are correct	TRUE















## Te Ara Tipuna Trail Application

Under Section 96 of the Resource Management Act 1991.

All information provided in your submission is available to the public (on request).

Submissions must be lodged before 5pm Friday 7 February 2025.

You can email your submission to: notifiedRC@gdc.govt.nz

LODGING INFORMATION			
Reference Number		RCS250128269	
	Submitted on	2025-01-19T15:30:06.1875258+13:00	

1. PERSON MAKING SUBMISSION			
Name in full	Pottinger		Paul Raymond
	Surname		First Name
45B Fleet Street, S	45B Fleet Street, Solway, Masterton 5810		
Address			
0275333019 NA			
Mobile	Mobile Other phone		
prpottinger@gmail.com			
Email address			

2. SUBMISSION ON				
Application Number	Gisborne District Council: LU-2023-112074-00; DL-2023-112075-00; LR-2023-112076-00; LL-2023-112077-00; LV-2023-112078-00 Bay of Plenty Regional Council: RM23-0508-AP  Ōpōtiki District Council: RC2024-04			
Name of Applicant	Te Ara Tipuna Trail Charitable Trust			
		Land Use, Discharge to Land, Land Disturbance, Land Use - Vegetation		
Brief description of proposed activity  Construction & use of a shared trail from Makore South) round to Opotiki (in the North of the East Co		`		
Position on application	٦		oppose	











The Walkway being given permission to go ahead

The reasons for making my submission are (briefly describe the reasons for your views:

Lack of infrastructure to support numbers of travellers through land in private ownership .eg, Suitable toilet facilities, stock containment and stock disruptions at crucial parts of the farming year.,no formed track on much of the proposed course of travel.

Any area often in extreme dry physical conditions with total fire bans in place.

Very sensitive wild life habitat which if disturbed will have dangerous consequences on endangered species ie Nuhiti Beach breeding colony.

The real danger of introducing disease or pest to the fauna ...eg The Myrtle Rust issues with Pohutukawa .

I wish the Commissioner Panel to make the following decision (give details, including the nature of any conditions sought):

To terminate this proposal. The proposal suggests The Camino de Santiago Way as an example . This is a totally different environment to the East Coast . They have clearly defined track and road..a significant number of accomodation points ..eg Hostel Back packer type facilities., in existence.Also a number of hospitality facilities to accomodate the visitors.

This is a significant difference between the regions.

3. Please indicate:	
I wish to speak at the Hearing in support of my submission	Yes
Would you consider presenting a joint case with others who have made a similar submission?	Yes

4. Confirmation	
Are you submitting this form on behalf of another person?	No
I confirm that all the above details are correct	TRUE















## Te Ara Tipuna Trail Application

Under Section 96 of the Resource Management Act 1991.

All information provided in your submission is available to the public (on request).

Submissions must be lodged before 5pm Friday 7 February 2025.

You can email your submission to: notifiedRC@gdc.govt.nz

LODGING INFORMATION		
Reference Number		RCS250128384
	Submitted on	2025-01-19T17:23:15.2078105+13:00

1. PERSON MAKING SUBMISSION			
Name in full	Petersen		Horiana
	Surname		First Name
611 Wainui Road, Kaiti, Gisborne 4010			
Address			
022 043 4915			
Mobile Other phone			
kevin.ana611D@gmail.com			
Email address			

2. SUBMISSION O	N		
Application Number	Gisborne District Council: LU-2023-112074-00; DL-2023-112075-00; LR-2023-112076-00; LL-2023-112077-00; LV-2023-112078-00  Bay of Plenty Regional Council: RM23-0508-AP  Ōpōtiki District Council: RC2024-04		
Name of Applicant	Te Ara Tipuna Trail Charitable Trust		
Type of Resource Cons	Land Use, Discharge to Land, Land Use - Lake/Riverbed, Land Disturbance, Land Use - Vegetation Clearance		
Brief description of pro	posed activity	Construction & use of a shared trail from Makorori (in the South) round to Opotiki (in the North of the East Coast)	
Position on application	٦		oppose











Our whenua is maori owned, as a shareholder of Maraehaka C3A I do not give this trust permission to use the paper road as this 500Km walking trail from Opotiki to Gisborne.

The reasons for making my submission are (briefly describe the reasons for your views:

This trust has legal ownership of our maori owned land and I will not give this trust permission for resource consent to use our maori land as part of this 500km walkway from Opotiki to Gisborne

I wish the Commissioner Panel to make the following decision (give details, including the nature of any conditions sought):

I do not give permission to the Gisborne District Council to make any land decisions on my behalf including resource consent sought by this trust to create a 500km walkway.

3. Please indicate:	
I wish to speak at the Hearing in support of my submission	Yes
Would you consider presenting a joint case with others who have made a similar submission?	Yes

4. Confirmation	
Are you submitting this form on behalf of another person?	No
I confirm that all the above details are correct	TRUE















## Te Ara Tipuna Trail Application

Under Section 96 of the Resource Management Act 1991.

All information provided in your submission is available to the public (on request).

Submissions must be lodged before 5pm Friday 7 February 2025.

You can email your submission to: notifiedRC@gdc.govt.nz

LODGING INFORMATION	
Reference Number	RCS250136084
Submitted on	22/01/2025 16:17

1. PERSON MAKING SUBMISSION			
Name in full	Going		Selena May
	Surname First Name		First Name
74B Domain Road, Whakatane 3120			
Address			
0223946142			
Mobile	Mobile Other phone		
selena.going@gmail.com			
Email address			

2. SUBMISSION O	N		
Application Number	Gisborne District Council: LU-2023-112074-00; DL-2023-112075-00; LR-2023-112076-00; LL-2023-112077-00; LV-2023-112078-00  Bay of Plenty Regional Council: RM23-0508-AP  Ōpōtiki District Council: RC2024-04		
Name of Applicant	Te Ara Tipuna Trail Charitable Trust		
Type of Resource Cons	sent applied for Land Use, Discharge to Land, Land Use - Lake/Riverbed, Land Disturbance, Land Use - Vegetation Clearance		
Brief description of pro	posed activity	Construction & use of a shared trail from Makorori (in the South) round to Opotiki (in the North of the East Coast)	
Position on application	٦		I oppose the application











I Oppose Stage 1 of Te Ara Tipuna Trail

The reasons for making my submission are (briefly describe the reasons for your views:

1. Property Rights and Land Use -The proposal infringes on the private property rights of landowners. -The planned trail crossing the property directly impacts our ability to manage and use the land as intended. -Any alteration of the land may restrict current and future uses, including agricultural, recreational, or personal activities. 2. Privacy Concerns - The proposed trail will result in a loss of privacy for our property. Increased foot traffic or visibility may disrupt our daily lives and create a sense of intrusion. -The proposed trail design and proximity to dwellings or private areas could expose private family activities to public view. 3. Environmental Impact -The proposed trail may cause environmental degradation to the land, including potential erosion, pollution, or disruption to local flora and fauna. -Sensitive ecosystems or water bodies within or near the property could be at risk of harm from construction or ongoing use of the trail. 4. Safety and Security Risks -The presence of a public trail crossing private property increases security risks, such as unauthorised access to the property, potential vandalism, or theft. -The safety of the landowners/whanau/leasee', their workers, and visitors could be compromised by the increased public presence. -The landowners/whanau/leasee' and their workers do not want to be responsible or liable for any Health & Safety breaches which maybe caused to users of the trail. -The landowners/whanau/leasee' and their workers do not want to be responsible or liable for any Health & Safety breaches which maybe caused to trail users due to unauthorised access onto the land owners land. 5. Economic and Financial Impact -The trail may reduce the property's value due to the perceived or actual loss of exclusivity, due to the increased foot traffic, or aesthetic changes. -Ongoing costs related to fencing, trail maintenance, or managing public interactions could become an additional financial burden on the landowner. 6.Cultural and Historical Consideration -If the property has any cultural, historical, or heritage significance, the proposed trail could compromise these values. -Traditional uses or customs associated with the land may be disrupted by the development. -Also, the trail passing in front of WAIRURU Marae and MARU-O-HINEMAKAAHO Marae, will affect vehicle parking adjacent Highway 35. -The proposed trail design and proximity to WAIRURU Marae and MARU-O-HINEMAKAAHO Marae, could expose private Marae activities to unwanted public view. 7. Consultation Process -The lack of clear communication and engagement with landowners to address their concerns about implications of the trail, seems to have been inadequate. 8. Legal and Planning Compliance -The council should provide clear evidence that the proposal aligns with district planning objectives and does not disproportionately affect private landowners and especially Māori owned land. 9. Land Blocks - with our Whanau Trust (directly affected by the proposed Te Ara Tipuna Trail) \*Waitangi Brown (Paraone) Whanau Trust" - Matapapa 2B, Block Id:35210, the proposed trail is located on the opposite side of Highway 35 from our boundary. -Lot 3B D.P.3183 Orete E, Block Id:36672, the proposed trail is located between the sea foreshore and our boundary. -Raekahu 22A, Block Id:36688, the proposed trail is located on the opposite side of Highway 35 from our boundary. -Raekahu 22B Sec.2, Block Id:36649, the proposed trail is located on the opposite side of Highway 35 from our boundary. -Waikawa No.2B, Block Id:39393, the proposed trail is located between the sea foreshore and our boundary. -Waikawa No.3, Block Id:39394, the proposed trail backs on to a small section of our boundary. -Motuaruhe 4D 2D, Block Id:39238, the proposed trail is located on the opposite side of Highway 35 from our boundary. -Motuaruhe 4G, Block Id:39243, the proposed trail is located between Highway 35 and our boundary. -Waikawa Pahaoa No.11, Block Id:37530, there is a large roadside berm, then the proposed trail is located on opposite side of Highway 35 from our boundary. -Te Kaha A3, Block Id:34211, this Block of land is a small peninsula by the sea foreshore, the proposed trail, though not directly located on the Block, the trail cuts right across the only access via land. Also, we disagree with the proposed placement of a toilet in this location due to its close proximity to the sea. Summary Please read our Whānau' concerns regarding our unrelenting objection to the application for Stage 1 of Te Ara Tipuna Trail, and objection towards the proposed Te Ara Tipuna Trail







I wish the Commissioner Panel to make the following decision (give details, including the nature of any conditions sought):

Terminate Te Ara Tipuna Trail Immediately

3. Please indicate:	
I wish to speak at the Hearing in support of my submission	No
Would you consider presenting a joint case with others who have made a similar submission?	No

4. Confirmation	
Are you submitting this form on behalf of another person?	No
I confirm that all the above details are correct	Yes







# THIS PAGE HAS BEEN **INTENTIONALLY LEFT BLANK**















## Te Ara Tipuna Trail Application

Under Section 96 of the Resource Management Act 1991.

All information provided in your submission is available to the public (on request).

Submissions must be lodged before 5pm Friday 7 February 2025.

You can email your submission to: notifiedRC@gdc.govt.nz

LODGING INFORMATION			
Reference Number		RCS250128478	
	Submitted on	2025-01-19T18:43:52.0784573+13:00	

1. PERSON MAKING SUBMISSION			
Name in full	Gage		Mellissa
	Surname		First Name
6 Sangro Crescen	Crescent, Otorohanga 3900		
Address			
021590465	021590465		465
Mobile	Other phone		
mellissa.gage76@gmail.com			
Email address			

2. SUBMISSION ON			
Application Number	Gisborne District Council: LU-2023-112074-00; DL-2023-112075-00; LR-2023-112076-00; LL-2023-112077-00; LV-2023-112078-00  Bay of Plenty Regional Council: RM23-0508-AP  Ōpōtiki District Council: RC2024-04		
Name of Applicant	Te Ara Tipuna Trail Charitable Trust		
Type of Resource Cons	sent applied for	Land Use, Discharge to Land, Land Use - Lake/Riverbed, Land Disturbance, Land Use - Vegetation Clearance	
Brief description of pro	posed activity	Construction & use of a shared trail from Makorori (in the South) round to Opotiki (in the North of the East Coast)	
Position on application	oppose		oppose











I oppose Stage 1 of Te Ara Tipuna Trail.

The reasons for making my submission are (briefly describe the reasons for your views:

Several valid concerns:

- 1. Environmental Impact
- 2. Property Rights
- 3. Safety Concerns
- 4. Maintenance and liability
- 5. Community impact
- 6. Aesthetic Value
- 7. Cultural insensitivities

I wish the Commissioner Panel to make the following decision (give details, including the nature of any conditions sought):

Terminate Te Ara Tipuna Trail immediately.

3. Please indicate:				
I wish to speak at the Hearing in support of my submission	No			
Would you consider presenting a joint case with others who have made a similar submission?	No			

4. Confirmation	
Are you submitting this form on behalf of another person?	No
I confirm that all the above details are correct	TRUE















## Te Ara Tipuna Trail Application

Under Section 96 of the Resource Management Act 1991.

All information provided in your submission is available to the public (on request).

Submissions must be lodged before 5pm Friday 7 February 2025.

You can email your submission to: notifiedRC@gdc.govt.nz

LODGING INFORMATION			
Reference Number		RCS250128528	
	Submitted on	2025-01-19T19:31:43.9381951+13:00	

1. PERSON MAKING SUBMISSION			
Name in full	Allison		Gina
	Surname		First Name
145 Planet Street, Carlisle, Carlisle 6101			
Address			
0468630757			
Mobile Other phone			ne
gina.m.allison@gmail.com			
Email address			

2. SUBMISSION ON			
Application Number	Gisborne District Council: LU-2023-112074-00; DL-2023-112075-00; LR-2023-112076-00; LL-2023-112077-00; LV-2023-112078-00  Bay of Plenty Regional Council: RM23-0508-AP  Ōpōtiki District Council: RC2024-04		
Name of Applicant	Te Ara Tipuna Trail Charitable Trust		
Type of Resource Cons	Disturbance, Land Use - Vegetation Clearance		
Brief description of pro			`
Position on application	neutral		











I've only just seen this kaupapa and there is a lot of information to consume. The gist of it is great. I would like to have seen more visual information i.e. video as this is a short attention span society now and many are reacting before being informed fully.

The reasons for making my submission are (briefly describe the reasons for your views:

I see this as an opportunity for business ventures, education around caring for our natural resources and improving houora (physical, mental, emotion, cultural, whenua), for people of all creeds to connect/reconnect with Papatuanuku, to consider returning to a more simple way of life for the betterment of our planet and our survival.

I wish the Commissioner Panel to make the following decision (give details, including the nature of any conditions sought):

To go ahead with seeking consent from directly affected parties in support of this project and to work towards providing further resources for directly affect parties to ensure we are fully supported in the consequences of it going ahead. E.g. Clearly identified and available avenues for assistance: If we give consent, how can we, if need be, withdraw consent for land being used? Grants for business ventures to utilise new opportunities etc,.

3. Please indicate:	
I wish to speak at the Hearing in support of my submission	No
Would you consider presenting a joint case with others who have made a similar submission?	No

4. Confirmation		
Are you submitting this form on behalf of another person?	No	
I confirm that all the above details are correct	TRUE	















## Te Ara Tipuna Trail Application

Under Section 96 of the Resource Management Act 1991.

All information provided in your submission is available to the public (on request).

Submissions must be lodged before 5pm Friday 7 February 2025.

You can email your submission to: notifiedRC@gdc.govt.nz

LODGING INFORMATION			
Reference Number		RCS250128652	
	Submitted on	2025-01-19T21:54:01.3600118+13:00	

1. PERSON MAKING SUBMISSION			
Name in full	Harris		Darnae
	Surname		First Name
67 Keppel avenue, CLINTON, Gladstone 4680			
Address			
0458269743			
Mobile C		Other phone	
darnae20@gmail.o	darnae20@gmail.com		
Email address			

2. SUBMISSION O	N		
Application Number	Gisborne District Council: LU-2023-112074-00; DL-2023-112075-00; LR-2023-112076-00; LL-2023-112077-00; LV-2023-112078-00  Bay of Plenty Regional Council: RM23-0508-AP  Ōpōtiki District Council: RC2024-04		
Name of Applicant	Te Ara Tipuna Trail Charitable Trust		
Type of Resource Consent applied for		Land Use, Discharge to Land, Land Disturbance, Land Use - Vegetation	
Brief description of proposed activity		Construction & use of a shared trail from Makorori (in the South) round to Opotiki (in the North of the East Coast)	
Position on application	٦		oppose









I oppose to stage 1 of Te Ara Tipuna Trail

The reasons for making my submission are (briefly describe the reasons for your views:

Community impact, Property Rights, Safety Concerns, Cultural Insensitivities, Environmental Impact, Property Rights.

I wish the Commissioner Panel to make the following decision (give details, including the nature of any conditions sought):

Terminate Te Ara Tipuna Trail IMMEDIATELY!!

3. Please indicate:	
I wish to speak at the Hearing in support of my submission	No
Would you consider presenting a joint case with others who have made a similar submission?	No

4. Confirmation	
Are you submitting this form on behalf of another person?	No
I confirm that all the above details are correct	TRUE















## Te Ara Tipuna Trail Application

Under Section 96 of the Resource Management Act 1991.

All information provided in your submission is available to the public (on request).

Submissions must be lodged before 5pm Friday 7 February 2025.

You can email your submission to: notifiedRC@gdc.govt.nz

LODGING INFORMATION		
	Reference Number	RCS250128688
	Submitted on	2025-01-19T23:14:07.2089032+13:00

1. PERSON MAKING SUBMISSION				
Name in full	Gage		Karley	
	Surname		First Name	
66 Highclere blvd, Marangaroo, Perth 6064				
Address				
Mobile Oti			ne	
karley.gage@outlook.com				
Email address				

2. SUBMISSION ON			
Application Number	Gisborne District Council: LU-2023-112074-00; DL-2023-112075-00; LR-2023-112076-00; LL-2023-112077-00; LV-2023-112078-00  Bay of Plenty Regional Council: RM23-0508-AP  Ōpōtiki District Council: RC2024-04		
Name of Applicant	Te Ara Tipuna Trail Charitable Trust		
Type of Resource Consent applied for		Land Use, Discharge to Land, Land Disturbance, Land Use - Vegetation	
Brief description of proposed activity		Construction & use of a shared tr South) round to Opotiki (in the Nor	`
Position on application			oppose











I oppose Stage 1 of Te Ara Tipuna Trail

The reasons for making my submission are (briefly describe the reasons for your views:

Several valid concerns:

- 1. Environmental Impact
- 2. Property Rights
- 3. Safety Concerns
- 4. Maintenance and liability 5. Community impact
- 6. Aesthetic Value
- 7. Cultural insensitivities

I wish the Commissioner Panel to make the following decision (give details, including the nature of any conditions sought):

Terminate Te Ara Tipuna Trail immediately

3. Please indicate:	
I wish to speak at the Hearing in support of my submission	No
Would you consider presenting a joint case with others who have made a similar submission?	No

4. Confirmation	
Are you submitting this form on behalf of another person?	No
I confirm that all the above details are correct	TRUE















## Te Ara Tipuna Trail Application

Under Section 96 of the Resource Management Act 1991.

All information provided in your submission is available to the public (on request).

Submissions must be lodged before 5pm Friday 7 February 2025.

You can email your submission to: notifiedRC@gdc.govt.nz

LODGING INFORMATION		
	Reference Number	RCS250128705
	Submitted on	2025-01-19T23:49:42.2797667+13:00

1. PERSON MAKING SUBMISSION				
Name in full	Anderson		Ngapania	
	Surname		First Name	
7 Kowhai Street, Matamata 3400				
Address				
Mobile Of			ne	
panz61@hotmail.com				
Email address				

2. SUBMISSION O	N		
Application Number	Gisborne District Council: LU-2023-112074-00; DL-2023-112075-00; LR-2023-112076-00; LL-2023-112077-00; LV-2023-112078-00  Bay of Plenty Regional Council: RM23-0508-AP  Ōpōtiki District Council: RC2024-04		
Name of Applicant	Te Ara Tipuna Trail Charitable Trust		
Type of Resource Consent applied for		Land Use, Discharge to Land, Land Use - Lake/Riverbed, Land Disturbance, Land Use - Vegetation Clearance	
Brief description of proposed activity		Construction & use of a shared trail from Makorori (in the South) round to Opotiki (in the North of the East Coast)	
Position on application	٦		oppose











The reasons for making my submission are (briefly describe the reasons for your views:

I do not support this..

Going thru private land an charging to walk it.

I wish the Commissioner Panel to make the following decision (give details, including the nature of any conditions sought):

To deny thus application

3. Please indicate:	
I wish to speak at the Hearing in support of my submission	No
Would you consider presenting a joint case with others who have made a similar submission?	No

4. Confirmation	
Are you submitting this form on behalf of another person?	No
I confirm that all the above details are correct	TRUE















## Te Ara Tipuna Trail Application

Under Section 96 of the Resource Management Act 1991.

All information provided in your submission is available to the public (on request).

Submissions must be lodged before 5pm Friday 7 February 2025.

You can email your submission to: notifiedRC@gdc.govt.nz

LODGING INFORMATION		
	Reference Number	RCS250128747
	Submitted on	2025-01-20T07:01:11.662235+13:00

	1. PERSON MAKING SUBMISSION			
N	lame in full	Gage		Nathan
		Surname		First Name
6 Sangro Crescent, Otorohanga 3900				
Address				
	02722		027228	5404
M	Mobile Other phone		ne	
natogage@y7mail.com				
En	Email address			

2. SUBMISSION ON			
Application Number	Gisborne District Council: LU-2023-112074-00; DL-2023-112075-00; LR-2023-112076-00; LL-2023-112077-00; LV-2023-112078-00  Bay of Plenty Regional Council: RM23-0508-AP  Ōpōtiki District Council: RC2024-04		
Name of Applicant	Te Ara Tipuna Trail Charitable Trust		
Type of Resource Consent applied for		Land Use, Discharge to Land, Land Disturbance, Land Use - Vegetation	
Brief description of proposed activity		Construction & use of a shared tr South) round to Opotiki (in the Nor	`
Position on application			oppose











I oppose Stage 1 of Te Ara Tipuna Trail.

The reasons for making my submission are (briefly describe the reasons for your views:

Several valid concerns:

- 1. Environmental Impact
- 2. Property Rights
- 3. Safety Concerns
- 4. Maintenance and liability
- 5. Community impact
- 6. Aesthetic Value
- 7. Cultural insensitivities

I wish the Commissioner Panel to make the following decision (give details, including the nature of any conditions sought):

Terminate Te Ara Tipuna Trail immediately.

3. Please indicate:	
I wish to speak at the Hearing in support of my submission	No
Would you consider presenting a joint case with others who have made a similar submission?	No

4. Confirmation	
Are you submitting this form on behalf of another person?	No
I confirm that all the above details are correct	TRUE















## Te Ara Tipuna Trail Application

Under Section 96 of the Resource Management Act 1991.

All information provided in your submission is available to the public (on request).

Submissions must be lodged before 5pm Friday 7 February 2025.

You can email your submission to: notifiedRC@gdc.govt.nz

LODGING INFORMATION	
Reference Number	RCS250128782
Submitted on	20/01/2025 07:39

1. PERSON MAKING SUBMISSION			
Name in full	Brown		Arthur Edward Walter
	Surname First Name		
16 Glenfinn Place, Massey, Auckland 0614			
Address			
021415991			
Mobile Other phone			
arthur.ew_brown@gmail.com			
Email address			

2. SUBMISSION ON			
Application Number	Gisborne District Council: LU-2023-112074-00; DL-2023-112075-00; LR-2023-112076-00; LL-2023-112077-00; LV-2023-112078-00 Bay of Plenty Regional Council: RM23-0508-AP  Ōpōtiki District Council: RC2024-04		
Name of Applicant	Te Ara Tipuna Trail Charitable Trust		
Type of Resource Consent applied for		Land Use, Discharge to Land, Land Use - Lake/Riverbed, Land Disturbance, Land Use - Vegetation Clearance	
Brief description of proposed activity		Construction & use of a shared trail from Makorori (in the South) round to Opotiki (in the North of the East Coast)	
Position on application			I oppose the application











I Oppose Stage 1 of Te Ara Tipuna Trail

The reasons for making my submission are (briefly describe the reasons for your views:

Valid concerns: 1.Property Rights and Land Use -The proposal infringes on the private property rights of landowners. -The planned trail crossing the property directly impacts our ability to manage and use the land as intended. -Any alteration of the land may restrict current and future uses, including agricultural, recreational, or personal activities. 2. Privacy Concerns - The proposed trail will result in a loss of privacy for our property. Increased foot traffic or visibility may disrupt our daily lives and create a sense of intrusion. -The proposed trail design and proximity to dwellings or private areas could expose private family activities to public view. 3. Environmental Impact - The proposed trail may cause environmental degradation to the land, including potential erosion, pollution, or disruption to local flora and fauna. -Sensitive ecosystems or water bodies within or near the property could be at risk of harm from construction or ongoing use of the trail. 4. Safety and Security Risks -The presence of a public trail crossing private property increases security risks, such as unauthorised access to the property, potential vandalism, or theft. -The safety of the landowners/whanau/leasee', their workers, and visitors could be compromised by the increased public presence. -The landowners/whanau/leasee' and their workers do not want to be responsible or liable for any Health & Safety breaches which maybe caused to users of the trail. -The landowners/whanau/leasee' and their workers do not want to be responsible or liable for any Health & Safety breaches which maybe caused to trail users due to unauthorised access onto the land owners land. 5. Economic and Financial Impact -The trail may reduce the property's value due to the perceived or actual loss of exclusivity, due to the increased foot traffic, or aesthetic changes. -Ongoing costs related to fencing, trail maintenance, or managing public interactions could become an additional financial burden on the landowner. 6.Cultural and Historical Consideration -If the property has any cultural, historical, or heritage significance, the proposed trail could compromise these values. -Traditional uses or customs associated with the land may be disrupted by the development. -Also, the trail passing in front of WAIRURU Marae and MARU-O-HINEMAKAAHO Marae, will affect vehicle parking adjacent Highway 35. -The proposed trail design and proximity to WAIRURU Marae and MARU-O-HINEMAKAAHO Marae, could expose private Marae activities to unwanted public view. 7. Consultation Process -The lack of clear communication and engagement with landowners to address their concerns about implications of the trail, seems to have been inadequate. 8. Legal and Planning Compliance -The council should provide clear evidence that the proposal aligns with district planning objectives and does not disproportionately affect private landowners and especially Māori owned land. 9. Land Blocks - with our Whanau Trust (directly affected by the proposed Te Ara Tipuna Trail) \*Waitangi Brown (Paraone) Whanau Trust" - Matapapa 2B, Block Id:35210, the proposed trail is located on the opposite side of Highway 35 from our boundary. -Lot 3B D.P.3183 Orete E, Block Id:36672, the proposed trail is located between the sea foreshore and our boundary. -Raekahu 22A, Block Id:36688, the proposed trail is located on the opposite side of Highway 35 from our boundary. -Raekahu 22B Sec.2, Block Id:36649, the proposed trail is located on the opposite side of Highway 35 from our boundary. -Waikawa No.2B, Block Id:39393, the proposed trail is located between the sea foreshore and our boundary. -Waikawa No.3, Block Id:39394, the proposed trail backs on to a small section of our boundary. -Motuaruhe 4D 2D, Block Id:39238, the proposed trail is located on the opposite side of Highway 35 from our boundary. -Motuaruhe 4G, Block Id:39243, the proposed trail is located between Highway 35 and our boundary. -Waikawa Pahaoa No.11, Block Id:37530, there is a large roadside berm, then the proposed trail is located on opposite side of Highway 35 from our boundary. -Te Kaha A3, Block Id:34211, this Block of land is a small peninsula by the sea foreshore, the proposed trail, though not directly located on the Block, the trail cuts right across the only access via land. Also, we disagree with the proposed placement of a toilet in this location due to its close proximity to the sea. Summary Please read our Whānau' concerns regarding our unrelenting objection to the application for Stage 1 of Te Ara Tipuna Trail, and objection towards the proposed Te Ara Tipuna Trail









I wish the Commissioner Panel to make the following decision (give details, including the nature of any conditions sought):

Terminate Te Ara Tipuna Trail Immediately

3. Please indicate:	
I wish to speak at the Hearing in support of my submission	No
Would you consider presenting a joint case with others who have made a similar submission?	No

4. Confirmation	
Are you submitting this form on behalf of another person?	No
I confirm that all the above details are correct	Yes







# THIS PAGE HAS BEEN **INTENTIONALLY LEFT BLANK**















## Te Ara Tipuna Trail Application

Under Section 96 of the Resource Management Act 1991.

All information provided in your submission is available to the public (on request).

Submissions must be lodged before 5pm Friday 7 February 2025.

You can email your submission to: notifiedRC@gdc.govt.nz

LODGING INFORMATION		
	Reference Number	RCS250129169
	Submitted on	2025-01-20T09:49:23.1555483+13:00

1. PERSON MAKING SUBMISSION			
Name in full	Redpath		Hayley
	Surname		First Name
181 Oliver Road, RD 1, Matawai 4075			
Address			
0274479588			
Mobile Other phone			
redpathcommunications@gmail.com			
Email address			

2. SUBMISSION ON				
Application Number	Gisborne District Council: LU-2023-112074-00; DL-2023-112075-00; LR-2023-112076-00; LL-2023-112077-00; LV-2023-112078-00  Bay of Plenty Regional Council: RM23-0508-AP  Ōpōtiki District Council: RC2024-04			
Name of Applicant	Te Ara Tipuna Trail Charitable Trust			
Type of Resource Consent applied for		Land Use, Discharge to Land, Land Disturbance, Land Use - Vegetation		
Brief description of proposed activity		Construction & use of a shared trail from Makorori (in the South) round to Opotiki (in the North of the East Coast)		
Position on application	n		support	











I support all aspects of the application.

The reasons for making my submission are (briefly describe the reasons for your views:

Iconic walking trails drive economic activity in a region, and this region needs something to bring back tourists and for locals to be part of, and be proud of. Here in our piece of paradise, please take things slowly with landowners and farmers who you want easements with, who initially may not see the joy, pride, and business opportunities the walkway will bring. People adjacent to a walkway may well set up a bed and breakfast as a commercial venture to offset the loss of their privacy if they wish, but shouldn't be cajoled into changing their lifestyle. This is a wonderful idea and I fully support it.

I wish the Commissioner Panel to make the following decision (give details, including the nature of any conditions sought):

Grant the resource consents.

In the future, please work with Motu Trails Cycle Trust if there are plans to allow horses on the trails as that would see a challenging mix of horses and cyclists on the portion of the track closer to Opotiki.

3. Please indicate:			
I wish to speak at the Hearing in support of my submission	No		
Would you consider presenting a joint case with others who have made a similar submission?	No		

4. Confirmation	
Are you submitting this form on behalf of another person?	No
I confirm that all the above details are correct	TRUE















## Te Ara Tipuna Trail Application

Under Section 96 of the Resource Management Act 1991.

All information provided in your submission is available to the public (on request).

Submissions must be lodged before 5pm Friday 7 February 2025.

You can email your submission to: notifiedRC@gdc.govt.nz

LODGING INFORMATION			
Reference Number		RCS250129777	
	Submitted on	2025-01-20T12:08:41.7912213+13:00	

1. PERSON MAKING SUBMISSION			
Name in full	Waititi		Maria
	Surname		First Name
47 Miramar North Road, Miramar, Wellington 6022			
Address			
0211251188 0211251188			
Mobile	Mobile Other phone		
coastiegurl@hotmail.com			
Email address			

2. SUBMISSION ON				
Application Number	Gisborne District Council: LU-2023-112074-00; DL-2023-112075-00; LR-2023-112076-00; LL-2023-112077-00; LV-2023-112078-00  Bay of Plenty Regional Council: RM23-0508-AP  Ōpōtiki District Council: RC2024-04			
Name of Applicant	Te Ara Tipuna Trail Charitable Trust			
Type of Resource Consent applied for		Land Use, Discharge to Land, Land Disturbance, Land Use - Vegetation		
Brief description of proposed activity		Construction & use of a shared trail from Makorori (in the South) round to Opotiki (in the North of the East Coast)		
Position on application	٦		oppose	











I'm against the idea of the Te Ara Tipuna tracks, bike lanes and walkers going through our properties

The reasons for making my submission are (briefly describe the reasons for your views:

The coast has had enough of these ideas coming from a city, that does not ask the people if they can take over their land to use as they please. They come with rubbish strewn across the Bay shit holes in bushes this is why they have stopped camping on the beach sides. No respect for the whenua. The government and council have helped themselves to land that don't belong to them and our people who went to war for this country had their lands taken away so no I will not agree to any of this garbage.

I wish the Commissioner Panel to make the following decision (give details, including the nature of any conditions sought):

Keep these people on the roadside no need to take away our lands just another scam from the government taking what's not theirs

3. Please indicate:	
I wish to speak at the Hearing in support of my submission	No
Would you consider presenting a joint case with others who have made a similar submission?	Yes

4. Confirmation	
Are you submitting this form on behalf of another person?	No
I confirm that all the above details are correct	TRUE















## Te Ara Tipuna Trail Application

Under Section 96 of the Resource Management Act 1991.

All information provided in your submission is available to the public (on request).

Submissions must be lodged before 5pm Friday 7 February 2025.

You can email your submission to: notifiedRC@gdc.govt.nz

LODGING INFORMATION			
Reference Number		RCS250129915	
	Submitted on	2025-01-20T12:35:29.0314448+13:00	

1. PERSON MAKING SUBMISSION				
Name in full	Evans		Linda	
	Surname		First Name	
16 Marian Drive,	16 Marian Drive, Inner Kaiti, Gisborne 4010			
Address				
0276019294				
Mobile Other phone				
iamlindaevans7750@gmail.com				
Email address				

2. SUBMISSION ON				
Application Number	Gisborne District Council: LU-2023-112074-00; DL-2023-112075-00; LR-2023-112076-00; LL-2023-112077-00; LV-2023-112078-00  Bay of Plenty Regional Council: RM23-0508-AP  Ōpōtiki District Council: RC2024-04			
Name of Applicant	Te Ara Tipuna Trail Charitable Trust			
Type of Resource Consent applied for		Land Use, Discharge to Land, Land Disturbance, Land Use - Vegetation		
Brief description of proposed activity		Construction & use of a shared trail from Makorori (in the South) round to Opotiki (in the North of the East Coast)		
Position on application	n		support	











I am in favour for the whole of Te Ara Tīpuna as long as land owners affected are supportive of traversing their property.

The reasons for making my submission are (briefly describe the reasons for your views:

It offers many opportunities for local people to learn about their community, to hopefully bring more kotahitanga amongst all of us choose to have this special area as our home.

And, bring in tourism from both across Aotearoa and internationally - many are familiar with the Camino de Santiago in western Europe.

I wish the Commissioner Panel to make the following decision (give details, including the nature of any conditions sought):

Any land owner who chooses not to give permission means alternative routes may not allow the trail instigatorsin Te Ara Tīpuna Trust to navigate sensible routes and could involve on/off trail......etc.

3. Please indicate:	
I wish to speak at the Hearing in support of my submission	No
Would you consider presenting a joint case with others who have made a similar submission?	Yes

4. Confirmation	
Are you submitting this form on behalf of another person?	No
I confirm that all the above details are correct	TRUE















## Te Ara Tipuna Trail Application

Under Section 96 of the Resource Management Act 1991.

All information provided in your submission is available to the public (on request).

Submissions must be lodged before 5pm Friday 7 February 2025.

You can email your submission to: notifiedRC@gdc.govt.nz

LODGING INFORMATION	
Reference Number	RCS250131281
Submitted on	2025-01-20T19:27:08.3326522+13:00

1. PERSON MAKING SUBMISSION			
Name in full	Anderson-Patterson		Memorie
	Surname		First Name
55 Lyell Road, Outer Kaiti, Gisborne 4010			
Address			
0210597056 068685705			
Mobile	Mobile Other phone		
linda.anderson09@gmail.com			
Email address			

2. SUBMISSION ON			
Application Number	Gisborne District Council: LU-2023-112074-00; DL-2023-112075-00; LR-2023-112076-00; LL-2023-112077-00; LV-2023-112078-00  Bay of Plenty Regional Council: RM23-0508-AP		
	Ōpōtiki District Council: RC2024-04		
Name of Applicant	Te Ara Tipuna Trail Charitable Trust		
Type of Resource Consent applied for Land Use, Discharge to Land, Land Use - Lake/Riverbed, Land Disturbance, Land Use - Vegetation Clearance			
Brief description of pro	Construction & use of a shared trail from Makorori (in the South) round to Opotiki (in the North of the East Coast)		
Position on application	١		support











Clearly state which parts of the application you support or oppose or wish to have amended: The reasons for making my submission are (briefly describe the reasons for your views: I wish the Commissioner Panel to make the following decision (give details, including the nature of any conditions sought):

3. Please indicate:	
I wish to speak at the Hearing in support of my submission	No
Would you consider presenting a joint case with others who have made a similar submission?	No

4. Confirmation	
Are you submitting this form on behalf of another person?	No
I confirm that all the above details are correct	TRUE















## Te Ara Tipuna Trail Application

Under Section 96 of the Resource Management Act 1991.

All information provided in your submission is available to the public (on request).

Submissions must be lodged before 5pm Friday 7 February 2025.

You can email your submission to: notifiedRC@gdc.govt.nz

LODGING INFORMATION		
	Reference Number	RCS250131621
	Submitted on	2025-01-21T06:34:31.4900161+13:00

1. PERSON MAKING SUBMISSION			
Name in full	Balle		Georgia
	Surname		First Name
3 Southwell Court	3 Southwell Court, Paraparaumu 5032		
Address			
0458620157			
Mobile Other phone			
geo027@outlook.com			
Email address			

2. SUBMISSION O	N		
Application Number	Gisborne District Council: LU-2023-112074-00; DL-2023-112075-00; LR-2023-112076-00; LL-2023-112077-00; LV-2023-112078-00  Bay of Plenty Regional Council: RM23-0508-AP  Ōpōtiki District Council: RC2024-04		
Name of Applicant	Te Ara Tipuna Trail Charitable Trust		
Type of Resource Cons	Land Use, Discharge to Land, Land Use - Lake/Riverbed, Land Disturbance, Land Use - Vegetation Clearance		
Brief description of pro	posed activity	Construction & use of a shared trail from Makorori (in the South) round to Opotiki (in the North of the East Coast)	
Position on application	٦		oppose











I oppose Stage 1 of Te Ara Tipuna Trail.

The reasons for making my submission are (briefly describe the reasons for your views:

Several valid concerns:

- 1. Environmental Impact
- 2. Property Rights
- 3. Safety Concerns
- 4. Maintenance and liability
- 5. Community impact
- 6. Aesthetic Value
- 7. Cultural insensitivities

I wish the Commissioner Panel to make the following decision (give details, including the nature of any conditions sought):

Terminate Te Ara Tipuna Trail immediately.

3. Please indicate:	
I wish to speak at the Hearing in support of my submission	No
Would you consider presenting a joint case with others who have made a similar submission?	No

4. Confirmation	
Are you submitting this form on behalf of another person?	No
I confirm that all the above details are correct	TRUE















## Te Ara Tipuna Trail Application

Under Section 96 of the Resource Management Act 1991.

All information provided in your submission is available to the public (on request).

Submissions must be lodged before 5pm Friday 7 February 2025.

You can email your submission to: notifiedRC@gdc.govt.nz

LODGING INFORMATION			
Reference Number		RCS250131630	
	Submitted on	2025-01-21T06:54:24.4828463+13:00	

1. PERSON MAKING SUBMISSION			
Name in full	wills		Chelah
	Surname		First Name
10057D State Hig	State Highway 35, RD 3, Opotiki 3199		
Address	Address		
0225650906			
Mobile Other			ne
chelah.wills@gmail.com			
Email address			

2. SUBMISSION O	2. SUBMISSION ON		
Application Number	Gisborne District Council: LU-2023-112074-00; DL-2023-112075-00; LR-2023-112076-00; LL-2023-112077-00; LV-2023-112078-00  Bay of Plenty Regional Council: RM23-0508-AP  Ōpōtiki District Council: RC2024-04		
Name of Applicant	Te Ara Tipuna Trail Charitable Trust		
Type of Resource Cons	sent applied for Land Use, Discharge to Land, Land Use - Lake/Riverbed, Land Disturbance, Land Use - Vegetation Clearance		
Brief description of pro	posed activity	Construction & use of a shared tr South) round to Opotiki (in the Nor	`
Position on application	oppose		











I oppose Stage 1 of Te Ara Tipuna Trail.

The reasons for making my submission are (briefly describe the reasons for your views:

As the grandchild of Alick Johnstone Robertson the land owner of Maori land lot 10057D/E, I oppose and do not consent to my grandfathers land to be built on or concidered a pathway in Te Are Tipuna Trail project.

for many reasons I am not in favour of this project, here are several points of concern.

- 1. The application makes assumptions that threaten property rights
- 2. The application fails to protect Māori rights to their taonga namely whenua, unimpeded access to fishing grounds, ancestral pathways and other taonga as determined by the hapū
- 3. The application unfairly assumes that landowners might consent consent should be obtained first and the application modified
- 4. Kaitiaki have maintained the targeted areas and it is an invasion of privacy to have these areas targeted by unrelated parties.

I wish the Commissioner Panel to make the following decision (give details, including the nature of any conditions sought):

Terminate Te Ara Tipuna Trail completely and immediately.

3. Please indicate:			
I wish to speak at the Hearing in support of my submission	Yes		
Would you consider presenting a joint case with others who have made a similar submission?	Yes		

4. Confirmation		
Are you submitting this form on behalf of another person?	No	
I confirm that all the above details are correct	TRUE	















## Te Ara Tipuna Trail Application

Under Section 96 of the Resource Management Act 1991.

All information provided in your submission is available to the public (on request).

Submissions must be lodged before 5pm Friday 7 February 2025.

You can email your submission to: notifiedRC@gdc.govt.nz

LODGING INFORMATION			
Reference Number		RCS250131637	
	Submitted on	2025-01-21T06:58:47.9694344+13:00	

1. PERSON MAKING SUBMISSION			
Name in full	Brown		Jenna
	Surname		First Name
40 Davies Road, Hurdon, New Plymouth 4310			
Address			
Mobile Other phone			ne
Hello@jennabrown.co.nz			
Email address			

2. SUBMISSION O	2. SUBMISSION ON		
Application Number	Gisborne District Council: LU-2023-112074-00; DL-2023-112075-00; LR-2023-112076-00; LL-2023-112077-00; LV-2023-112078-00  Bay of Plenty Regional Council: RM23-0508-AP  Ōpōtiki District Council: RC2024-04		
Name of Applicant	Te Ara Tipuna Trail Charitable Trust		
Type of Resource Cons	sent applied for Land Use, Discharge to Land, Land Use - Lake/Riverbed, Land Disturbance, Land Use - Vegetation Clearance		
Brief description of pro	posed activity	Construction & use of a shared tr South) round to Opotiki (in the Nor	`
Position on application	oppose		











I oppose Stage 1 of Te Ara Tipuna Trail.

The reasons for making my submission are (briefly describe the reasons for your views:

Several valid concerns:

- 1. Environmental Impact
- 2. Property Rights
- 3. Safety Concerns

I wish the Commissioner Panel to make the following decision (give details, including the nature of any conditions sought):

Terminate Te Ara Tipuna Trail immediately.

3. Please indicate:			
I wish to speak at the Hearing in support of my submission	No		
Would you consider presenting a joint case with others who have made a similar submission?	No		

4. Confirmation	
Are you submitting this form on behalf of another person?	No
I confirm that all the above details are correct	TRUE















## Te Ara Tipuna Trail Application

Under Section 96 of the Resource Management Act 1991.

All information provided in your submission is available to the public (on request).

Submissions must be lodged before 5pm Friday 7 February 2025.

You can email your submission to: notifiedRC@gdc.govt.nz

LODGING INFORMATION			
Reference Number		RCS250131639	
	Submitted on	2025-01-21T07:02:47.1245255+13:00	

1. PERSON MAKING SUBMISSION				
Name in full	Young		Shayla	
	Surname		First Name	
40 Davies Road, I	s Road, Hurdon, New Plymouth 4310			
Address				
Mobile Other phone			ne	
Shaylajessieyoung@gmail.com				
Email address				

2. SUBMISSION ON			
Application Number	Gisborne District Council: LU-2023-112074-00; DL-2023-112075-00; LR-2023-112076-00; LL-2023-112077-00; LV-2023-112078-00  Bay of Plenty Regional Council: RM23-0508-AP  Ōpōtiki District Council: RC2024-04		
Name of Applicant	Te Ara Tipuna Trail Charitable Trust		
Type of Resource Consent applied for		Land Use, Discharge to Land, Land Disturbance, Land Use - Vegetation	
Brief description of proposed activity		Construction & use of a shared tr South) round to Opotiki (in the Nor	`
Position on application			oppose











I oppose Stage 1 of Te Ara Tipuna Trail.

The reasons for making my submission are (briefly describe the reasons for your views:

Land security is by the right of the land owner, their should never be reason for land ownders to feel a threat from confiscation.

I wish the Commissioner Panel to make the following decision (give details, including the nature of any conditions sought):

Terminate Te Ara Tipuna Trail immediately.

3. Please indicate:	
I wish to speak at the Hearing in support of my submission	No
Would you consider presenting a joint case with others who have made a similar submission?	No

4. Confirmation	
Are you submitting this form on behalf of another person?	No
I confirm that all the above details are correct	TRUE















## Te Ara Tipuna Trail Application

Under Section 96 of the Resource Management Act 1991.

All information provided in your submission is available to the public (on request).

Submissions must be lodged before 5pm Friday 7 February 2025.

You can email your submission to: notifiedRC@gdc.govt.nz

LODGING INFORMATION	
Reference Number	RCS250131643
Submitted on	2025-01-21T07:09:44.2949896+13:00

1. PERSON MAKING SUBMISSION				
Name in full	Te Huna		Letitia	
	Surname		First Name	
23 Farm Street, Mount Maunganui 3116				
Address				
Mobile Other phone				
teashtehuna13@gmail.com				
Email address				

2. SUBMISSION O	N		
Application Number	Gisborne District Council: LU-2023-112074-00; DL-2023-112075-00; LR-2023-112076-00; LL-2023-112077-00; LV-2023-112078-00 Bay of Plenty Regional Council: RM23-0508-AP  Ōpōtiki District Council: RC2024-04		
Name of Applicant	Te Ara Tipuna Trail Charitable Trust		
Type of Resource Consent applied for		Land Use, Discharge to Land, Land Disturbance, Land Use - Vegetation	
Brief description of proposed activity		Construction & use of a shared tr South) round to Opotiki (in the Nor	`
Position on application	٦		oppose











I oppose Stage 1 of Te Ara Tipuna Trail.

The reasons for making my submission are (briefly describe the reasons for your views:

I oppose as this is a breach to Te Tiriti o Waitangi and also a breach for land owner rights

I wish the Commissioner Panel to make the following decision (give details, including the nature of any conditions sought):

Terminate Te Ara Tipuna Trail immediately.

3. Please indicate:	
I wish to speak at the Hearing in support of my submission	No
Would you consider presenting a joint case with others who have made a similar submission?	No

4. Confirmation		
Are you submitting this form on behalf of another person?	No	
I confirm that all the above details are correct	TRUE	















## Te Ara Tipuna Trail Application

Under Section 96 of the Resource Management Act 1991.

All information provided in your submission is available to the public (on request).

Submissions must be lodged before 5pm Friday 7 February 2025.

You can email your submission to: notifiedRC@gdc.govt.nz

LODGING INFORMATION	
Reference Number	RCS250131644
Submitted on	2025-01-21T07:15:32.5474649+13:00

1. PERSON MAKING SUBMISSION				
Name in full	Morris		Chonny	
	Surname		First Name	
10156 State Highway 35, RD 3, Opotiki 3199				
Address				
Mobile Other phone				
chondan.morris96@gmail.com				
Email address				

2. SUBMISSION O	N		
Application Number	Gisborne District Council: LU-2023-112074-00; DL-2023-112075-00; LR-2023-112076-00; LL-2023-112077-00; LV-2023-112078-00 Bay of Plenty Regional Council: RM23-0508-AP  Ōpōtiki District Council: RC2024-04		
Name of Applicant	Te Ara Tipuna Trail Charitable Trust		
Type of Resource Consent applied for		Land Use, Discharge to Land, Land Disturbance, Land Use - Vegetation	
Brief description of proposed activity		Construction & use of a shared tr South) round to Opotiki (in the Nor	`
Position on application	٦		oppose











I oppose Stage 1 of Te Ara Tipuna Trail.

The reasons for making my submission are (briefly describe the reasons for your views:

it goes against Te Tiriti o Waitangi and land ownder rights

I wish the Commissioner Panel to make the following decision (give details, including the nature of any conditions sought):

Terminate Te Ara Tipuna Trail immediately.

3. Please indicate:	
I wish to speak at the Hearing in support of my submission	No
Would you consider presenting a joint case with others who have made a similar submission?	No

4. Confirmation	
Are you submitting this form on behalf of another person?	No
I confirm that all the above details are correct	TRUE















# Te Ara Tipuna Trail Application

Under Section 96 of the Resource Management Act 1991.

All information provided in your submission is available to the public (on request).

Submissions must be lodged before 5pm Friday 7 February 2025.

You can email your submission to: notifiedRC@gdc.govt.nz

LODGING INFORMATION			
Reference Number		RCS250131645	
	Submitted on	2025-01-21T07:21:14.325026+13:00	

1. PERSON MAKING SUBMISSION				
Name in full	Robertson		Jackie	
	Surname		First Name	
10 Aurora Street,	a Street, Hei Hei, Christchurch 8042			
Address	ess			
Mobile C		Other phone		
jaqua2000@hotmail.com				
Email address				

2. SUBMISSION OF	2. SUBMISSION ON		
Application Number	Gisborne District Council: LU-2023-112074-00; DL-2023-112075-00; LR-2023-112076-00; LL-2023-112077-00; LV-2023-112078-00  Bay of Plenty Regional Council: RM23-0508-AP  Ōpōtiki District Council: RC2024-04		
Name of Applicant	Te Ara Tipuna Trail Charitable Trust		
Type of Resource Cons	Disturbance, Land Use - Vegetation Clearance		
Brief description of pro			
Position on application	oppose		











I oppose Stage 1 of Te Ara Tipuna Trail.

The reasons for making my submission are (briefly describe the reasons for your views:

As a granddaughter of Mirimama Robertson Nee Paora and Robbie Robertson of land lot 10057C I oppose strongly to my whanau whenua to be un-rightfully taken with no consent.

I wish the Commissioner Panel to make the following decision (give details, including the nature of any conditions sought):

Terminate Te Ara Tipuna Trail immediately.

3. Please indicate:	
I wish to speak at the Hearing in support of my submission	No
Would you consider presenting a joint case with others who have made a similar submission?	No

4. Confirmation	
Are you submitting this form on behalf of another person?	No
I confirm that all the above details are correct	TRUE













# Te Ara Tipuna Trail Application

Under Section 96 of the Resource Management Act 1991.

All information provided in your submission is available to the public (on request).

Submissions must be lodged before 5pm Friday 7 February 2025.

You can email your submission to: notifiedRC@gdc.govt.nz

LODGING INFORMATION			
Reference Number		RCS250131750	
	Submitted on	2025-01-21T08:39:53.8845765+13:00	

1. PERSON MAKING SUBMISSION				
Name in full	McGhee		Ramai	
	Surname		First Name	
8663 State Highw	ghway 35, RD 3, Opotiki 3199			
Address				
0273075638	02		02040203500	
Mobile	Other phone		ne	
renee.rogers03@gmail.com				
Email address				

2. SUBMISSION O	2. SUBMISSION ON			
Application Number	Gisborne District Council: LU-2023-112074-00; DL-2023-112075-00; LR-2023-112076-00; LL-2023-112077-00; LV-2023-112078-00  Bay of Plenty Regional Council: RM23-0508-AP  Ōpōtiki District Council: RC2024-04			
Name of Applicant	Te Ara Tipuna Trail Charitable Trust			
Type of Resource Cons	sent applied for	Land Use, Discharge to Land, Land Disturbance, Land Use - Vegetation		
Brief description of pro	posed activity	Construction & use of a shared tr South) round to Opotiki (in the Nor	`	
Position on application	oppose		oppose	











I oppose all parts of the application that require any kind of use of my land.

The reasons for making my submission are (briefly describe the reasons for your views:

Whanau land is for Māori whanau, not anyone and everyone else.

I wish the Commissioner Panel to make the following decision (give details, including the nature of any conditions sought):

To decline all consents required for this proposal.

3. Please indicate:			
I wish to speak at the Hearing in support of my submission	No		
Would you consider presenting a joint case with others who have made a similar submission?	No		

4. Confirmation	
Are you submitting this form on behalf of another person?	Yes
I confirm that all the above details are correct	TRUE















# Te Ara Tipuna Trail Application

Under Section 96 of the Resource Management Act 1991.

All information provided in your submission is available to the public (on request).

Submissions must be lodged before 5pm Friday 7 February 2025.

You can email your submission to: notifiedRC@gdc.govt.nz

LODGING INFORMATION			
Reference Number		RCS250131758	
	Submitted on	2025-01-21T08:43:30.1261451+13:00	

1. PERSON	1. PERSON MAKING SUBMISSION		
Name in full	Walker		Tania Maraea
	Surname		First Name
1 Elm Street, Mangapapa, Gisborne 4010			
Address			
0311043255			
Mobile Other phone			ne
taniawalker81@hotmail.com			
Email address			

2. SUBMISSION ON			
Application Number	Gisborne District Council: LU-2023-112074-00; DL-2023-112075-00; LR-2023-112076-00; LL-2023-112077-00; LV-2023-112078-00  Bay of Plenty Regional Council: RM23-0508-AP  Ōpōtiki District Council: RC2024-04		
Name of Applicant	Te Ara Tipuna Trail Charitable Trust		
Type of Resource Consent applied for		Land Use, Discharge to Land, Land Disturbance, Land Use - Vegetation	
Brief description of proposed activity		Construction & use of a shared tr South) round to Opotiki (in the Nor	`
Position on application			oppose











I disagree with this entire application, my whanau land would be used for this pathway. I see no need to create when public roadways exist and are not up to standard. Creating further public access on private whanau whenua for unknowns, foreign persons who have no business other than for their enjoyment, I can not support. Our whanau whom still live in quiet, peaceful tranquility away from the hustle of main roads, this is how it has been for generations and for generations of whanau that continue to visit. I see this pathway as set for persons who specialize in money, meaning the benefit is to those who already have much of it, not just the creators and planners but those who will be using it. Whanau Ngati Porou, Whanau Apanui I'm sure will be minor users of this if it went ahead.

The reasons for making my submission are (briefly describe the reasons for your views:

As stated above, not for the benefit of those on and of the land now and past. Cutting into private whenua with this blanket proposal cannot be justified in any way.

I wish the Commissioner Panel to make the following decision (give details, including the nature of any conditions sought):

Decline the application. Go back to applicants and get them to seek upgrades to current public highway.

3. Please indicate:	
I wish to speak at the Hearing in support of my submission	No
Would you consider presenting a joint case with others who have made a similar submission?	Yes

4. Confirmation	
Are you submitting this form on behalf of another person?	No
I confirm that all the above details are correct	TRUE













# Te Ara Tipuna Trail Application

Under Section 96 of the Resource Management Act 1991.

All information provided in your submission is available to the public (on request).

Submissions must be lodged before 5pm Friday 7 February 2025.

You can email your submission to: notifiedRC@gdc.govt.nz

LODGING INFORMATION		
	Reference Number	RCS250132518
	Submitted on	2025-01-21T11:54:28.5060634+13:00

1. PERSON MAKING SUBMISSION				
Name in full	Schieber		Scott	
	Surname		First Name	
13 Richardson Avenue, Whataupoko, Gisborne 4010				
Address				
0273337073				
Mobile Oti			ne	
dr.schieber@gmail.com				
Email address				

2. SUBMISSION ON			
Application Number	Gisborne District Council: LU-2023-112074-00; DL-2023-112075-00; LR-2023-112076-00; LL-2023-112077-00; LV-2023-112078-00  Bay of Plenty Regional Council: RM23-0508-AP  Ōpōtiki District Council: RC2024-04		
Name of Applicant	Te Ara Tipuna Trail Charitable Trust		
Type of Resource Consent applied for		Land Use, Discharge to Land, Land Use - Lake/Riverbed, Land Disturbance, Land Use - Vegetation Clearance	
Brief description of proposed activity		Construction & use of a shared trail from Makorori (in the South) round to Opotiki (in the North of the East Coast)	
Position on application			support











I support the creation of this trail.

The reasons for making my submission are (briefly describe the reasons for your views:

I've seen the enthusiasm for trails like Te Araroa here in Aotearoa, and things like the Camino de Santiago in Spain (and others). These trails are wonderful, low-impact and lower infrastructure upkeep cost ways to bring people and tourist dollars to local communities, and also foster communication between towns and regions with the greater world. Services along the way (hotels/hostels, restaurants) benefit from the income brought in. Unlike activities like forestry, a trail is not destructive to the land, is sustainable, and may help transform the area into industries that are healthier to the whenua and the people living there.

I wish the Commissioner Panel to make the following decision (give details, including the nature of any conditions sought):

Approve the necessary legal permits and allowances to get the trail completed.

3. Please indicate:	
I wish to speak at the Hearing in support of my submission	No
Would you consider presenting a joint case with others who have made a similar submission?	Yes

4. Confirmation		
Are you submitting this form on behalf of another person?	No	
I confirm that all the above details are correct	TRUE	















# Te Ara Tipuna Trail Application

Under Section 96 of the Resource Management Act 1991.

All information provided in your submission is available to the public (on request).

Submissions must be lodged before 5pm Friday 7 February 2025.

You can email your submission to: notifiedRC@gdc.govt.nz

LODGING INFORMATION		
	Reference Number	RCS250132753
	Submitted on	2025-01-21T13:00:46.435679+13:00

1. PERSON MAKING SUBMISSION				
Name in full	Waimotu		Edwards	
	Surname		First Name	
1944 Mata Road, RD 1, Tokomaru Bay 4079				
Address				
0225894596				
Mobile Other phone				
waimotu.edwards@gmail.com				
Email address				

2. SUBMISSION ON			
Application Number	Gisborne District Council: LU-2023-112074-00; DL-2023-112075-00; LR-2023-112076-00; LL-2023-112077-00; LV-2023-112078-00 Bay of Plenty Regional Council: RM23-0508-AP  Ōpōtiki District Council: RC2024-04		
Name of Applicant	Te Ara Tipuna Trail Charitable Trust		
Type of Resource Consent applied for		Land Use, Discharge to Land, Land Disturbance, Land Use - Vegetation	
Brief description of proposed activity		Construction & use of a shared to South) round to Opotiki (in the Nor	
Position on application	٦		oppose











All of it.

The reasons for making my submission are (briefly describe the reasons for your views:

Our rohe needs to focus on real problems before investing in a new problem.

I wish the Commissioner Panel to make the following decision (give details, including the nature of any conditions sought):

Fix the roads you already have before making a new walkway through our iwi.

3. Please indicate:	
I wish to speak at the Hearing in support of my submission	No
Would you consider presenting a joint case with others who have made a similar submission?	No

4. Confirmation	
Are you submitting this form on behalf of another person?	No
I confirm that all the above details are correct	TRUE















# Te Ara Tipuna Trail Application

Under Section 96 of the Resource Management Act 1991.

All information provided in your submission is available to the public (on request).

Submissions must be lodged before 5pm Friday 7 February 2025.

You can email your submission to: notifiedRC@gdc.govt.nz

LODGING INFORMATION		
	Reference Number	RCS250132838
	Submitted on	2025-01-21T13:26:17.9749601+13:00

1. PERSON MAKING SUBMISSION			
Name in full	Harrison		Ernie hunt
	Surname		First Name
324 Waikawa Road, RD 1, Tokomaru Bay 4079			
Address			
0220159855			
Mobile Other p		Other pho	ne
Ernie.waikawa@gmail.com			
Email address			

2. SUBMISSION ON			
Application Number	Gisborne District Council: LU-2023-112074-00; DL-2023-112075-00; LR-2023-112076-00; LL-2023-112077-00; LV-2023-112078-00  Bay of Plenty Regional Council: RM23-0508-AP  Ōpōtiki District Council: RC2024-04		
Name of Applicant	Te Ara Tipuna Trail Charitable Trust		
Type of Resource Consent applied for		Land Use, Discharge to Land, Land Disturbance, Land Use - Vegetation	
Brief description of proposed activity		Construction & use of a shared tr South) round to Opotiki (in the Nor	`
Position on application			oppose











I oppose the whole thing.

The reasons for making my submission are (briefly describe the reasons for your views:

I'm making this submission because I don't want strangers walking over my land and being responsible for the and whatever they leave behind on my land.

I wish the Commissioner Panel to make the following decision (give details, including the nature of any conditions sought):

3. Please indicate:	
I wish to speak at the Hearing in support of my submission	No
Would you consider presenting a joint case with others who have made a similar submission?	No

4. Confirmation	
Are you submitting this form on behalf of another person?	No
I confirm that all the above details are correct	TRUE















# Te Ara Tipuna Trail Application

Under Section 96 of the Resource Management Act 1991.

All information provided in your submission is available to the public (on request).

Submissions must be lodged before 5pm Friday 7 February 2025.

You can email your submission to: notifiedRC@gdc.govt.nz

LODGING INFORMATION		
	Reference Number	RCS250133044
	Submitted on	2025-01-21T14:18:54.5539656+13:00

1. PERSON MAKING SUBMISSION			
Name in full	Savage		Tauhinga
	Surname		First Name
6121D State Highway 35, RD 3, Opotiki 3199			
Address			
0278100862			
Mobile Other phone		ne	
dennysavage2@gmail.com			
Email address			

2. SUBMISSION ON			
Application Number	Gisborne District Council: LU-2023-112074-00; DL-2023-112075-00; LR-2023-112076-00; LL-2023-112077-00; LV-2023-112078-00  Bay of Plenty Regional Council: RM23-0508-AP  Ōpōtiki District Council: RC2024-04		
Name of Applicant	Te Ara Tipuna Trail Charitable Trust		
Type of Resource Consent applied for		Land Use, Discharge to Land, Land Disturbance, Land Use - Vegetation	
Brief description of proposed activity		Construction & use of a shared tr South) round to Opotiki (in the Nor	`
Position on application			oppose











I don't support any of this.

The reasons for making my submission are (briefly describe the reasons for your views:

My home is on the Trail and wouldn't want strangers to be going in and out of my section.

I wish the Commissioner Panel to make the following decision (give details, including the nature of any conditions sought):

3. Please indicate:	
I wish to speak at the Hearing in support of my submission	No
Would you consider presenting a joint case with others who have made a similar submission?	No

4. Confirmation	
Are you submitting this form on behalf of another person?	No
I confirm that all the above details are correct	TRUE















# Te Ara Tipuna Trail Application

Under Section 96 of the Resource Management Act 1991.

All information provided in your submission is available to the public (on request).

Submissions must be lodged before 5pm Friday 7 February 2025.

You can email your submission to: notifiedRC@gdc.govt.nz

LODGING INFORMATION		
	Reference Number	RCS250133504
	Submitted on	2025-01-21T16:30:08.9321741+13:00

1. PERSON MAKING SUBMISSION			
Name in full	Lake		Jane
	Surname		First Name
138 Wellington Street, Opotiki 3122			
Address			
0273157333 073157333			
Mobile	Mobile Other phone		
janel@opotikicol.school.nz			
Email address			

2. SUBMISSION ON				
Application Number	Gisborne District Council: LU-2023-112074-00; DL-2023-112075-00; LR-2023-112076-00; LL-2023-112077-00; LV-2023-112078-00  Bay of Plenty Regional Council: RM23-0508-AP  Ōpōtiki District Council: RC2024-04			
Name of Applicant	Te Ara Tipuna Trail Charitable Trust			
Type of Resource Consent applied for		Land Use, Discharge to Land, Land Disturbance, Land Use - Vegetation		
Brief description of pro	Construction & use of a shared trail from Makorori (in South) round to Opotiki (in the North of the East Coast)		· ·	
Position on application	٦		oppose	











I oppose the trail going through our property at Waihau Bay.

The reasons for making my submission are (briefly describe the reasons for your views:

We run a private farm; we have animals there, and family members live there.

I wish the Commissioner Panel to make the following decision (give details, including the nature of any conditions sought):

Not to give consent to this application.

3. Please indicate:	
I wish to speak at the Hearing in support of my submission	Yes
Would you consider presenting a joint case with others who have made a similar submission?	Yes

4. Confirmation		
Are you submitting this form on behalf of another person?	No	
I confirm that all the above details are correct	TRUE	















# Te Ara Tipuna Trail Application

Under Section 96 of the Resource Management Act 1991.

All information provided in your submission is available to the public (on request).

Submissions must be lodged before 5pm Friday 7 February 2025.

You can email your submission to: notifiedRC@gdc.govt.nz

LODGING INFORMATION			
Reference Number		RCS250133550	
	Submitted on	2025-01-21T16:47:58.3052451+13:00	

1. PERSON MAKING SUBMISSION			
Name in full	Lake		Jane
	Surname		First Name
138 Wellington S	138 Wellington Street, Opotiki 3122		
Address			
0273157333 073157333			
Mobile	Mobile Other phone		
janel@opotikicol.school.nz			
Email address			

2. SUBMISSION ON				
Application Number	Gisborne District Council: LU-2023-112074-00; DL-2023-112075-00; LR-2023-112076-00; LL-2023-112077-00; LV-2023-112078-00  Bay of Plenty Regional Council: RM23-0508-AP  Ōpōtiki District Council: RC2024-04			
Name of Applicant	Te Ara Tipuna Trail Charitable Trust			
Type of Resource Consent applied for		Land Use, Discharge to Land, Land Disturbance, Land Use - Vegetation		
Brief description of proposed activity  Construction & use of a shared trail from Makore South) round to Opotiki (in the North of the East Co		`		
Position on application	٦		oppose	











I oppose the trail going through our property at Waihau Bay.

The reasons for making my submission are (briefly describe the reasons for your views:

We run a private farm; we have animals there, and family members live there.

I wish the Commissioner Panel to make the following decision (give details, including the nature of any conditions sought):

Not to give consent to this application.

3. Please indicate:	
I wish to speak at the Hearing in support of my submission	Yes
Would you consider presenting a joint case with others who have made a similar submission?	Yes

4. Confirmation		
Are you submitting this form on behalf of another person?	No	
I confirm that all the above details are correct	TRUE	















# Te Ara Tipuna Trail Application

Under Section 96 of the Resource Management Act 1991.

All information provided in your submission is available to the public (on request).

Submissions must be lodged before 5pm Friday 7 February 2025.

You can email your submission to: notifiedRC@gdc.govt.nz

LODGING INFORMATION			
Reference Number		RCS250133559	
Submitted on		2025-01-21T16:51:20.1127466+13:00	

1. PERSON MAKING SUBMISSION			
Name in full	Te Moana		Veronica Te Rangimarie
	Surname		First Name
5 Te Ruinga Place	5 Te Ruinga Place, RD 3, Opotiki 3199		
Address			
Mobile	Mobile Other phone		
rontem@xtra.co.nz			
Email address			

2. SUBMISSION ON				
Application Number	Gisborne District Council: LU-2023-112074-00; DL-2023-112075-00; LR-2023-112076-00; LL-2023-112077-00; LV-2023-112078-00  Bay of Plenty Regional Council: RM23-0508-AP  Ōpōtiki District Council: RC2024-04			
Name of Applicant	Te Ara Tipuna Trail Charitable Trust			
Type of Resource Consent applied for		Land Use, Discharge to Land, Land Disturbance, Land Use - Vegetation		
Brief description of proposed activity  Construction & use of a shared trail from Makor South) round to Opotiki (in the North of the East Co		`		
Position on application	٦		oppose	











I oppose the part where the trail proposes to cross over our whenua at, Maungaroa 1 Section 27 Reserve State Highway 35, the area it proposes to cross over and to run along the beach is under a Reservation Trust and has been set aside as a reserve or urupa for the exclusive use for the 'Uri' (descendants) of Tatana Wharepapa. At no time do the conditions of the Reservation allow for the use of any other person or person(s) especially the public. The site is maintained by the owners and has an active governing body of Trustees, who have recently fenced off the area due to rubbish being dumped in the nearby stream, which has been cleared and continues to be monitored by the owners.

# The reasons for making my submission are (briefly describe the reasons for your views:

The proposed area is for the exclusive use for the 'Uri' of Tatana Wharepapa, historically the proposed area is part of a historical pa site known as - Omaranga, the site was used historically as a 'waahi tapu' as the nearby stream 'Oraka' was used to wash our tupapaku. The proposed trail will cause damage to the environment as we know it and is also viewed as being culturally insensitive not to mention inappropriate for strangers to walk on our site regarded as 'waahi tapu' and the mana of our tipuna, this use of this area as a proposed trail will be strongly objected too.

I wish the Commissioner Panel to make the following decision (give details, including the nature of any conditions sought):

Withdraw all applications by Te Ara Tipuna Charitable Trust where the proposal crosses Maungaroa 1 Section 27, this will directly impact the ability of owners and beneficiaries to the exclusive use of our whenua as set in the Reserves Act. The cultural report deems our part of the trail as being YELLOW, I strongly oppose the rating of our whenua as the land is of significant historical value as a 'waahi tapu' it is an historical pa site, recorded at Heritage NZ. As Trustees, land-owner, we are the Kaitiaki, guardians of our whenua, we hold this in trust for the use of our whanau, mokopuna and generations to come, and we will defend any attempts to wrest our whenua from us.

3. Please indicate:	
I wish to speak at the Hearing in support of my submission	Yes
Would you consider presenting a joint case with others who have made a similar submission?	Yes

4. Confirmation	
Are you submitting this form on behalf of another person?	No
I confirm that all the above details are correct	TRUE















# Te Ara Tipuna Trail Application

Under Section 96 of the Resource Management Act 1991.

All information provided in your submission is available to the public (on request).

Submissions must be lodged before 5pm Friday 7 February 2025.

You can email your submission to: notifiedRC@gdc.govt.nz

LODGING INFORMATION	
Reference Number	RCS250133624
Submitted on	2025-01-21T17:24:33.6354949+13:00

1. PERSON MAKING SUBMISSION			
Name in full	courtier		Sharon
	Surname		First Name
22 Gardiner Grove, Wainuiomata, Lower Hutt 5014			
Address			
0272323314			
Mobile	Mobile Other phone		
Kaiapoi@hotmail.com			
Email address			

2. SUBMISSION O	N		
Application Number	Gisborne District Council: LU-2023-112074-00; DL-2023-112075-00; LR-2023-112076-00; LL-2023-112077-00; LV-2023-112078-00  Bay of Plenty Regional Council: RM23-0508-AP  Ōpōtiki District Council: RC2024-04		
Name of Applicant	Te Ara Tipuna Trail Charitable Trust		
Type of Resource Cons	urce Consent applied for Land Use, Discharge to Land, Land Use - Lake/Riverbed, Land Disturbance, Land Use - Vegetation Clearance		
Brief description of pro	posed activity	Construction & use of a shared trail from Makorori (in the South) round to Opotiki (in the North of the East Coast)	
Position on application	٦		oppose











I oppose Stage 1 of Te Ara Tipuna Trail.

The reasons for making my submission are (briefly describe the reasons for your views:

This is a threat to my people and our wahi tapu (caultural insensitives), this is concering to us as our land in the east cost was never up for sale, to be asked in such a manner for Te Ara Tipuna to place a walking track on our whenua that was not personally consulted face to face but rather via letter in the mail, causes major concern for myself and my community.

I wish the Commissioner Panel to make the following decision (give details, including the nature of any conditions sought):

Terminate Te Ara Tipuna Trail immediately.

3. Please indicate:	
I wish to speak at the Hearing in support of my submission	No
Would you consider presenting a joint case with others who have made a similar submission?	No

4. Confirmation	
Are you submitting this form on behalf of another person?	No
I confirm that all the above details are correct	TRUE















# Te Ara Tipuna Trail Application

Under Section 96 of the Resource Management Act 1991.

All information provided in your submission is available to the public (on request).

Submissions must be lodged before 5pm Friday 7 February 2025.

You can email your submission to: notifiedRC@gdc.govt.nz

LODGING INFORMATION	
Reference Number	RCS250133637
Submitted on	2025-01-21T17:32:36.6512139+13:00

1. PERSON MAKING SUBMISSION			
Name in full	Vincent		Miranda
	Surname		First Name
116 Cameron Road, Te Puke 3119			
Address			
0211260093			
Mobile Other phone			
mirandav@hotmail.co.nz			
Email address			

2. SUBMISSION O	N		
Application Number	Gisborne District Council: LU-2023-112074-00; DL-2023-112075-00; LR-2023-112076-00; LL-2023-112077-00; LV-2023-112078-00  Bay of Plenty Regional Council: RM23-0508-AP  Ōpōtiki District Council: RC2024-04		
Name of Applicant	Te Ara Tipuna Trail Charitable Trust		
Type of Resource Cons	Disturbance, Land Use - Vegetation Clearance		
Brief description of pro	posed activity	Construction & use of a shared trail from Makorori (in the South) round to Opotiki (in the North of the East Coast)	
Position on application	٦		oppose











I oppose Stage 1 of Te Ara Tipuna Trail.

The reasons for making my submission are (briefly describe the reasons for your views:

Several valid concerns:

- 1. Environmental Impact
- 2. Property Rights
- 3. Safety Concerns
- 4. Maintenance and liability
- 5. Community impact
- 6. Cultural insensitivities
- 7. Breach of Te Tiriti o Waitangi

I wish the Commissioner Panel to make the following decision (give details, including the nature of any conditions sought):

Terminate Te Ara Tipuna Trail immediately.

3. Please indicate:	
I wish to speak at the Hearing in support of my submission	No
Would you consider presenting a joint case with others who have made a similar submission?	No

4. Confirmation	
Are you submitting this form on behalf of another person?	No
I confirm that all the above details are correct	TRUE















# Te Ara Tipuna Trail Application

Under Section 96 of the Resource Management Act 1991.

All information provided in your submission is available to the public (on request).

Submissions must be lodged before 5pm Friday 7 February 2025.

You can email your submission to: notifiedRC@gdc.govt.nz

LODGING INFORMATION			
Reference Number Submitted on		RCS250133660	
		2025-01-21T17:46:12.4832758+13:00	

1. PERSON MAKING SUBMISSION			
Name in full	Christie		Leroy
	Surname		First Name
197 Drury Hills R	ry Hills Road, RD 1, Drury 2577		
Address			
02102778637			
Mobile	Mobile Other phone		
leroychristiee@gmail.co.nz			
Email address			

2. SUBMISSION ON			
Application Number	Gisborne District Council: LU-2023-112074-00; DL-2023-112075-00; LR-2023-112076-00; LL-2023-112077-00; LV-2023-112078-00  Bay of Plenty Regional Council: RM23-0508-AP  Ōpōtiki District Council: RC2024-04		
Name of Applicant	Te Ara Tipuna Trail Charitable Trust		
Type of Resource Cons	Disturbance, Land Use - Vegetation Clearance  Construction & use of a shared trail from Makorori (in the South) round to Opotiki (in the North of the East Coast)		
Brief description of pro			`
Position on application			











I oppose Stage 1 of Te Ara Tipuna Trail.

The reasons for making my submission are (briefly describe the reasons for your views:

I oppose as tangata whenua of Raukokore/Waihau Bay If the Te Ara Tipuna trails are proposing to take land from homeowners, homeowners who reply with no submission due to no internet, understanding, unable to print or navigation around online forms it raises significant issues about land rights, property ownership, and local community involvement in decisions that affect their homes and livelihoods.

I wish the Commissioner Panel to make the following decision (give details, including the nature of any conditions sought):

Terminate Te Ara Tipuna Trail immediately.

3. Please indicate:			
I wish to speak at the Hearing in support of my submission	No		
Would you consider presenting a joint case with others who have made a similar submission?	No		

4. Confirmation	
Are you submitting this form on behalf of another person?	No
I confirm that all the above details are correct	TRUE















# Te Ara Tipuna Trail Application

Under Section 96 of the Resource Management Act 1991.

All information provided in your submission is available to the public (on request).

Submissions must be lodged before 5pm Friday 7 February 2025.

You can email your submission to: notifiedRC@gdc.govt.nz

LODGING INFORMATION			
Note: One of the state of		RCS250133667	
		2025-01-21T17:52:04.6660469+13:00	

1. PERSON MAKING SUBMISSION				
Name in full	full Chalmers  Surname		Sheree	
			First Name	
197 Drury Hills R	Drury Hills Road, RD 1, Drury 2577			
Address				
Mobile Other pho			ne	
Sheree.chalmers@gmail.com				
Email address				

2. SUBMISSION ON			
Application Number	Gisborne District Council: LU-2023-112074-00; DL-2023-112075-00; LR-2023-112076-00; LL-2023-112077-00; LV-2023-112078-00  Bay of Plenty Regional Council: RM23-0508-AP  Ōpōtiki District Council: RC2024-04		
Name of Applicant	Te Ara Tipuna Trail Charitable Trust		
Type of Resource Cons	Disturbance, Land Use - Vegetation Clearance  Construction & use of a shared trail from Makorori (in the South) round to Opotiki (in the North of the East Coast)		
Brief description of pro			`
Position on application			











I oppose Stage 1 of Te Ara Tipuna Trail.

The reasons for making my submission are (briefly describe the reasons for your views:

I oppose as someone from Raukokore/waihau bay against this project as it tramples on the environment of our land and my peoples manamotuhake.

I wish the Commissioner Panel to make the following decision (give details, including the nature of any conditions sought):

Terminate Te Ara Tipuna Trail immediately.

3. Please indicate:			
I wish to speak at the Hearing in support of my submission	No		
Would you consider presenting a joint case with others who have made a similar submission?	No		

4. Confirmation	
Are you submitting this form on behalf of another person?	No
I confirm that all the above details are correct	TRUE















# Te Ara Tipuna Trail Application

Under Section 96 of the Resource Management Act 1991.

All information provided in your submission is available to the public (on request).

Submissions must be lodged before 5pm Friday 7 February 2025.

You can email your submission to: notifiedRC@gdc.govt.nz

LODGING INFORMATION			
Kereren Frenniser		RCS250134361	
		2025-01-22T09:38:50.888916+13:00	

	1. PERSON MAKING SUBMISSION			
	Name in full Callaghan			Taiamai
Surname				First Name
	10104 State Highway 35, Waihau Bay, Opotiki 3199			
	Address			
	02108250241			50231
	Mobile Other phone			ne
	tai.93@hotmail.co.nz			
	Email address			

2. SUBMISSION ON			
Application Number	Gisborne District Council: LU-2023-112074-00; DL-2023-112075-00; LR-2023-112076-00; LL-2023-112077-00; LV-2023-112078-00 Bay of Plenty Regional Council: RM23-0508-AP  Ōpōtiki District Council: RC2024-04		
Name of Applicant	Te Ara Tipuna Trail Charitable Trust		
Type of Resource Consent applied for		Land Use, Discharge to Land, Land Disturbance, Land Use - Vegetation	
Brief description of pro	posed activity	Construction & use of a shared trail from Makorori (in the South) round to Opotiki (in the North of the East Coast)	
Position on application			oppose









I oppose access to private land, to land that is untouched, and to land that is protected.

I would be open to the idea of putting a foot path along side the main highway 35.

The reasons for making my submission are (briefly describe the reasons for your views:

I am against it because it is a violation of our rights to our land.

I wish the Commissioner Panel to make the following decision (give details, including the nature of any conditions sought):

To deny the application of the Te Ara Tipuna Trail.

3. Please indicate:	
I wish to speak at the Hearing in support of my submission	No
Would you consider presenting a joint case with others who have made a similar submission?	No

4. Confirmation	
Are you submitting this form on behalf of another person?	No
I confirm that all the above details are correct	TRUE















# Te Ara Tipuna Trail Application

Under Section 96 of the Resource Management Act 1991.

All information provided in your submission is available to the public (on request).

Submissions must be lodged before 5pm Friday 7 February 2025.

You can email your submission to: notifiedRC@gdc.govt.nz

LODGING INFORMATION		
	Reference Number	RCS250134441
	Submitted on	2025-01-22T10:00:35.1978875+13:00

1. PERSON MAKING SUBMISSION			
Name in full	Matenga		Marise
	Surname		First Name
610 Gladstone Road, Te Hapara, Gisborne 4010			
Address			
0223829751			
Mobile	Mobile Other phone		
matenga68@gmail.com			
Email address			

2. SUBMISSION ON			
Application Number	Gisborne District Council: LU-2023-112074-00; DL-2023-112075-00; LR-2023-112076-00; LL-2023-112077-00; LV-2023-112078-00 Bay of Plenty Regional Council: RM23-0508-AP  Ōpōtiki District Council: RC2024-04		
Name of Applicant	Te Ara Tipuna Trail Charitable Trust		
Type of Resource Consent applied for		Land Use, Discharge to Land, Land Disturbance, Land Use - Vegetation	
Brief description of pro	posed activity	Construction & use of a shared to South) round to Opotiki (in the Nor	
Position on application	٦		oppose











I oppose the creation of public trails through private properties due to concerns about landowner privacy and rights. Landowners, especially whānau who have worked hard to secure their land, should not be forced to share it with the public without compensation or consideration for the impacts on their privacy and security.

I also oppose the lack of clarity around the long-term maintenance and financial sustainability of the trail. The proposal does not clearly outline how the trail will be maintained, who will be responsible for upkeep, or how funding will be secured. Without a clear plan, there is a risk that the trail could fall into disrepair, creating further burdens for landowners and local communities. A clear and transparent plan for maintenance and funding should be established to ensure the trail remains safe and functional without burdening landowners.

# The reasons for making my submission are (briefly describe the reasons for your views:

The creation of public trails through private properties raises significant concerns regarding the privacy and rights of landowners, particularly for those who have invested considerable time and effort to purchase land for their personal use. Many landowners, especially whānau who have worked hard to secure a property, may feel compelled to share it with the wider public without receiving compensation or consideration for the potential impacts on their privacy and security. It is essential to recognize and respect the importance of privacy for these individuals and families, as well as their right to enjoy and maintain their land as they see fit.

The lack of clarity surrounding the long-term maintenance and financial sustainability of the trail. It is not clear how the trail will be maintained, who will be responsible for its upkeep, or what resources will be allocated to ensure its ongoing management. Without a clear plan detailing the allocation of funds and the identification of responsible parties, there is a significant concern that the trail may fall into disrepair over time. Additionally, there is no indication of what will happen if the maintenance budget runs out, raising questions about the longterm viability of the project. For such an initiative to be successful, a comprehensive and transparent plan for maintenance and funding must be established to ensure the trail remains safe and functional for public use without imposing undue burdens on landowners or local communities.

I wish the Commissioner Panel to make the following decision (give details, including the nature of any conditions sought):

I wish the Gisborne District Council to make the following decision: I request that the proposal for public trails through private properties be reconsidered unless there is clear financial compensation for landowners. If landowners are not compensated for the use of their land, it creates an unfair cost burden. Additionally, I request that the council ensures a clear, transparent plan for trail maintenance and a sustainable financial model is in place, to prevent any undue burden on landowners or local communities. Furthermore, I request that any additions or changes to the proposal be communicated directly to the landowners first and foremost, as they were not made aware of these details prior to the creation of this consent. Without these assurances, I believe the proposal should not proceed.

3. Please indicate:				
I wish to speak at the Hearing in support of my submission	No			
Would you consider presenting a joint case with others who have made a similar submission?	No			









4. Confirmation	
Are you submitting this form on behalf of another person?	No
I confirm that all the above details are correct	TRUE





# THIS PAGE HAS BEEN **INTENTIONALLY LEFT BLANK**















# Te Ara Tipuna Trail Application

Under Section 96 of the Resource Management Act 1991.

All information provided in your submission is available to the public (on request).

Submissions must be lodged before 5pm Friday 7 February 2025.

You can email your submission to: notifiedRC@gdc.govt.nz

LODGING INFORMATION		
	Reference Number	RCS250134608
	Submitted on	2025-01-22T10:48:15.4851888+13:00

1. PERSON MAKING SUBMISSION				
Name in full	Wallace		Andrea	
	Surname		First Name	
143 Pa Road, RD 3, Gisborne 4073				
Address				
0221984184				
Mobile	Mobile Other phone			
anjwallace@gmail.com				
Email address				

2. SUBMISSION ON			
Application Number	Gisborne District Council: LU-2023-112074-00; DL-2023-112075-00; LR-2023-112076-00; LL-2023-112077-00; LV-2023-112078-00 Bay of Plenty Regional Council: RM23-0508-AP  Ōpōtiki District Council: RC2024-04		
Name of Applicant	Te Ara Tipuna Trail Charitable Trust		
Type of Resource Consent applied for		Land Use, Discharge to Land, Land Use - Lake/Riverbed, Land Disturbance, Land Use - Vegetation Clearance	
Brief description of proposed activity		Construction & use of a shared trail from Makorori (in the South) round to Opotiki (in the North of the East Coast)	
Position on application		oppose	











I don't agree with all the consent applications made for the Te Ara Tipuna Track. I don't agree with them tracking through maori owned land they don't own and strongly oppose the application

The reasons for making my submission are (briefly describe the reasons for your views:

I don't believe the Te Ara Tipuna track will benefit tairawhiti, our land and our people. I dont believe it will create more job opportunities unless its cleaning up rubbish And I strongly disagree with it.

I wish the Commissioner Panel to make the following decision (give details, including the nature of any conditions sought):

No to Te Ara Tipuna walkways Application and concents.

3. Please indicate:	
I wish to speak at the Hearing in support of my submission	No
Would you consider presenting a joint case with others who have made a similar submission?	No

4. Confirmation	
Are you submitting this form on behalf of another person?	No
I confirm that all the above details are correct	TRUE















## Te Ara Tipuna Trail Application

Under Section 96 of the Resource Management Act 1991.

All information provided in your submission is available to the public (on request).

Submissions must be lodged before 5pm Friday 7 February 2025.

You can email your submission to: notifiedRC@gdc.govt.nz

LODGING INFORMATION		
	Reference Number	RCS250134937
	Submitted on	2025-01-22T11:01:32.1924684+13:00

1. PERSON MAKING SUBMISSION			
Name in full	Wallace		Andrea June
Surname First Name			First Name
95 Salisbury Road, Awapuni, Gisborne 4010			
Address			
	068670482		
Mobile Other phone			
anjjwallace@gmail.com			
Email address			

2. SUBMISSION ON			
Application Number	Gisborne District Council: LU-2023-112074-00; DL-2023-112075-00; LR-2023-112076-00; LL-2023-112077-00; LV-2023-112078-00  Bay of Plenty Regional Council: RM23-0508-AP  Ōpōtiki District Council: RC2024-04		
Name of Applicant	Te Ara Tipuna Trail Charitable Trust		
Type of Resource Cons	nsent applied for Land Use, Discharge to Land, Land Use - Lake/Riverbed, L. Disturbance, Land Use - Vegetation Clearance		
Brief description of proposed activity		Construction & use of a shared trail from Makorori (in the South) round to Opotiki (in the North of the East Coast)	
Position on application	on oppose		











Clearly state which parts of the application you support or oppose or wish to have amended:
Whānau if you dont want this to happen lodge a submission the for is in the comments
First thing they ask for is application number ( LU-2020-112074 ) is what you put in
Any comments ( I OPPOSE THIS BILL)
NO ACCESS FOR WALK WAY
OR COPY N PASTE
High Level points for all documents in the application:
Key Whānau Concerns from All Documents
1. Heritage and Archaeological Concerns (Heritage and Archaeological Assessment &
Historic Heritage Management Plan)
☐ Unrecorded Sites at Risk: Not all wāhi tapu and heritage sites are fully recorded, and
hidden sites could be disturbed.
o Concern: Without detailed surveys, digging or construction could harm sacred
places or urupā (burial grounds).
☐ Red and Yellow Zones: The trail crosses high-risk areas where known or likely
archaeological sites exist. These areas require specific management.
o Concern: Whānau worry about damage to historic sites without strong
protections during construction.
☐ Cultural Monitoring: Conditions require cultural monitors during work, but whānau
may want more clarity on their role.
o Concern: Whānau need confidence that their cultural voices will be prioritized
on the ground.
2. Cultural Impact Concerns (Cultural Impact Assessment)
☐ Limited Detail: The report takes a high-level approach and doesn't fully address
impacts to specific sites or hapū.
o Concern: Whānau may feel their history and cultural values have not been
fully considered.
☐ Trust in Representation: The authors claim strong local connections, but some
whānau may question whether all voices were heard.











o Concern: Whānau want assurance that local hapū, marae, and iwi
representatives fully endorse the process.
3. Environmental Concerns (Ecological and Heritage Management Reports)
☐ Damage to Ecosystems: Foot traffic, construction, and new public access could harm
native bush, waterways, and wildlife.
o Concern: These changes may affect kai gathering, water quality, and mauri
(life force) of the land.
☐ Lack of Detailed Plans: While mitigation is mentioned, whānau may question how
well these measures will protect sensitive environments.
o Concern: Whānau want clear and enforceable plans to avoid permanent
damage.
4. Recreational and Social Concerns (Social & Recreational Impact Assessments)
☐ Loss of Kai Gathering and Hunting Access: The trail may disrupt traditional areas
for hunting, fishing, and gathering.
o Concern: Whānau may lose access or face competition for these resources
from increased public use.
☐ Health and Safety Risks: Visitors unfamiliar with the whenua may create risks or
wander into unsafe, culturally sensitive areas.
o Concern: Whānau worry about accidents and harm to people and the land.
☐ Increased Foot Traffic: More visitors could cause environmental wear and damage,
such as erosion or rubbish.
o Concern: This could harm both cultural and natural values of the whenua.
5. Consultation and Engagement Concerns (Consultation and Engagement Report)
☐ Gaps in Engagement: The report acknowledges not all groups or individuals have
been consulted.
o Concern: Whānau may feel their input was rushed or incomplete.
☐ Pressure to Endorse: The project has strong institutional backing, but whānau may
feel pressured to agree without full information.
o Concern: Whānau need more time and clarity to make informed decisions.
Detailed High Level Points for Individual Sections of the Application
Key Points for Opposition Based on Appendix-10: Cultural Impact Assessment:
1. Concerns About the Author's Credibility
o The report was prepared by Pahou and Associates Ltd, a company claiming









familiarity with the area and iwi relationships. However, the document lacks evidence of deep consultation with all affected whanau, hapū, and iwi.

- o Concern: Whānau may feel their voices, cultural views, or concerns are not properly represented or prioritized in this assessment.
- 2. Limited Detail on Specific Cultural Impacts
- o The author acknowledges that the report does not go into detail about the cultural impacts on specific sites due to the size of the project (400 land blocks, multiple iwi/hapū).
- o Concern: This lack of detailed cultural assessment raises the risk of significant wahi tapu or sacred sites being overlooked or poorly protected..
- 3. Focus on Economic Outcomes Over Tangata Whenua Values
- o The report highlights economic and tourism opportunities, such as attracting visitors and creating cultural showcases.
- o Concern: Whānau may feel the emphasis on economic benefits undermines the deeper importance of protecting whenua, cultural identity, and the relationships tangata whenua have with the land.

Key Points for Opposition Based on Heritage and

Archaeological Assessment:

- 1. Not All Heritage Sites Are Known or Registered
- o The report says that many important sites, like wāhi tapu or old settlements, are not officially recorded

The reasons for making my submission are (briefly describe the reasons for your views:

Whānau if you dont want this to happen lodge a submission the for is in the comments....

First thing they ask for is application number (LU-2020-112074) is what you put in.....

Any comments (I OPPOSE THIS BILL)

NO ACCESS FOR WALK WAY ....

OR..... COPY N PASTE

High Level points for all documents in the application:

Key Whānau Concerns from All Documents











1. Heritage and Archaeological Concerns (Heritage and Archaeological Assessment &
Historic Heritage Management Plan)
☐ Unrecorded Sites at Risk: Not all wāhi tapu and heritage sites are fully recorded, and
hidden sites could be disturbed.
o Concern: Without detailed surveys, digging or construction could harm sacred
places or urupā (burial grounds).
☐ Red and Yellow Zones: The trail crosses high-risk areas where known or likely
archaeological sites exist. These areas require specific management.
o Concern: Whānau worry about damage to historic sites without strong
protections during construction.
☐ Cultural Monitoring: Conditions require cultural monitors during work, but whānau
may want more clarity on their role.
o Concern: Whānau need confidence that their cultural voices will be prioritized
on the ground.
2. Cultural Impact Concerns (Cultural Impact Assessment)
☐ Limited Detail: The report takes a high-level approach and doesn't fully address
impacts to specific sites or hapū.
o Concern: Whānau may feel their history and cultural values have not been
fully considered.
☐ Trust in Representation: The authors claim strong local connections, but some
whānau may question whether all voices were heard.
o Concern: Whānau want assurance that local hapū, marae, and iwi
representatives fully endorse the process.
3. Environmental Concerns (Ecological and Heritage Management Reports)
☐ Damage to Ecosystems: Foot traffic, construction, and new public access could harm
native bush, waterways, and wildlife.
o Concern: These changes may affect kai gathering, water quality, and mauri
(life force) of the land.
☐ Lack of Detailed Plans: While mitigation is mentioned, whānau may question how
well these measures will protect sensitive environments.
o Concern: Whānau want clear and enforceable plans to avoid permanent
damage.
4. Recreational and Social Concerns (Social & Recreational Impact Assessments)









☐ Loss of Kai Gathering and Hunting Access: The trail may disrupt traditional areas
for hunting, fishing, and gathering.
o Concern: Whānau may lose access or face competition for these resources
from increased public use.
☐ Health and Safety Risks: Visitors unfamiliar with the whenua may create risks or
wander into unsafe, culturally sensitive areas.
o Concern: Whānau worry about accidents and harm to people and the land.
☐ Increased Foot Traffic: More visitors could cause environmental wear and damage,
such as erosion or rubbish.
o Concern: This could harm both cultural and natural values of the whenua.
5. Consultation and Engagement Concerns (Consultation and Engagement Report)
☐ Gaps in Engagement: The report acknowledges not all groups or individuals have
been consulted.
o Concern: Whānau may feel their input was rushed or incomplete.
☐ Pressure to Endorse: The project has strong institutional backing, but whānau may
feel pressured to agree without full information.
o Concern: Whānau need more time and clarity to make informed decisions.
Detailed High Level Points for Individual Sections of the Application
Key Points for Opposition Based on Appendix-10: Cultural Impact Assessment:
1. Concerns About the Author's Credibility
o The report was prepared by Pahou and Associates Ltd, a company claiming
familiarity with the area and iwi relationships. However, the document lacks
evidence of deep consultation with all affected whanau, hapū, and iwi.
o Concern: Whānau may feel their voices, cultural views, or concerns are not
properly represented or prioritized in this assessment.
2. Limited Detail on Specific Cultural Impacts
o The author acknowledges that the report does not go into detail about the
cultural impacts on specific sites due to the size of the project (400 land
blocks, multiple iwi/hapū).
o Concern: This lack of detailed cultural assessment raises the risk of
significant wāhi tapu or sacred sites being overlooked or poorly protected
3. Focus on Economic Outcomes Over Tangata Whenua Values
o The report highlights economic and tourism opportunities, such as attracting







visitors and creating cultural showcases.  o Concern: Whānau may feel the emphasis on economic benefits undermines the deeper importance of protecting whenua, cultural identity, and the relationships tangata whenua have with the land. Key Points for Opposition Based on Heritage and Archaeological Assessment:  1. Not All Heritage Sites Are Known or Registered o The report says that many important sites, like wāhi tapu or old settlements, are not officially recorded  1 wish the Commissioner Panel to make the following decision (give details, including the nature of any conditions sought):  Whānau if you dont want this to happen lodge a submission the for is in the comments  First thing they ask for is application number ( LU-2020-112074 ) is what you put in  Any comments ( I OPPOSE THIS BILL)  NO ACCESS FOR WALK WAY  OR COPY N PASTE  High Level points for all documents in the application: Key Whānau Concerns from All Documents 1. Heritage and Archaeological Concerns (Heritage and Archaeological Assessment & Historic Heritage Management Plan)  □ Unrecorded Sites at Risk: Not all wāhi tapu and heritage sites are fully recorded, and hidden sites could be disturbed.  o Concern: Without detailed surveys, digging or construction could harm sacred places or urupā (burial grounds).  □ Red and Yellow Zones: The trail crosses high-risk areas where known or likely archaeological sites exist. These areas require specific management.  o Concern: Whānau worry about damage to historic sites without strong protections during construction.  □ Cultural Monitoring: Conditions require cultural monitors during work, but whānau may want more clarity on their role.	
the deeper importance of protecting whenua, cultural identity, and the relationships tangata whenua have with the land.  Key Points for Opposition Based on Heritage and Archaeological Assessment:  1. Not All Heritage Sites Are Known or Registered on The report says that many important sites, like wahi tapu or old settlements, are not officially recorded.  I wish the Commissioner Ponel to make the following decision (give defails, including the nature of any conditions sought):  Whānau if you dont want this to happen lodge a submission the for is in the comments  First thing they ask for is application number ( LU-2020-112074 ) is what you put in  Any comments ( I OPPOSE THIS BILL)  NO ACCESS FOR WALK WAY  OR COPY N PASTE  High Level points for all documents in the application:  Key Whānau Concerns from All Documents  1. Heritage and Archaeological Concerns (Heritage and Archaeological Assessment & Historic Heritage Management Plan)  Unrecorded Sites at Risk: Not all wähi tapu and heritage sites are fully recorded, and hidden sites could be disturbed.  o Concern: Without detailed surveys, digging or construction could harm sacred places or urupā (burial grounds).  Red and Yellow Zones: The trail crosses high-risk areas where known or likely archaeological sites exist. These areas require specific management.  o Concern: Whānau worry about damage to historic sites without strong protections during construction.  Cultural Monitoring: Conditions require cultural monitors during work, but whānau	visitors and creating cultural showcases.
relationships tangata whenua have with the land.  Key Points for Opposition Based on Heritage and Archaeological Assessment:  1. Not All Heritage Sites Arc Known or Registered o The report says that many important sites, like wähi tapu or old settlements, are not officially recorded  I wish the Commissioner Ponel to make the following decision (give defails, including the nature of any conditions sought):  Whānau if you dont want this to happen lodge a submission the for is in the comments  First thing they ask for is application number ( LU-2020-112074 ) is what you put in  Any comments (1 OPPOSE THIS BILL)  NO ACCESS FOR WALK WAY  OR COPY N PASTE  High Level points for all documents in the application:  Key Whānau Concerns from All Documents 1. Heritage and Archaeological Concerns (Heritage and Archaeological Assessment & Historic Heritage Management Plan)  Unrecorded Sites at Risk: Not all wähi tapu and heritage sites are fully recorded, and hidden sites could be disturbed.  o Concern: Without detailed surveys, digging or construction could harm sacred places or urupā (burial grounds).  Red and Yellow Zones: The trail crosses high-risk areas where known or likely archaeological sites exist. These areas require specific management.  o Concern: Whānau worry about damage to historic sites without strong protections during construction.	o Concern: Whānau may feel the emphasis on economic benefits undermines
Key Points for Opposition Based on Heritage and Archaeological Assessment:  1. Not All Heritage Sites Are Known or Registered on the report says that many important sites, like wāhi tapu or old settlements, are not officially recorded.  I wish the Commissioner Panel to make the following decision (give defails, including the nature of any conditions sought):  Whānau if you dont want this to happen lodge a submission the for is in the comments  First thing they ask for is application number ( LU-2020-112074 ) is what you put in  Any comments ( I OPPOSE THIS BILL)  NO ACCESS FOR WALK WAY  OR COPY N PASTE  High Level points for all documents in the application:  Key Whānau Concerns from All Documents  1. Heritage and Archaeological Concerns (Heritage and Archaeological Assessment & Historic Heritage Management Plan)  Unrecorded Sites at Risk: Not all wāhi tapu and heritage sites are fully recorded, and hidden sites could be disturbed.  o Concern: Without detailed surveys, digging or construction could harm sacred places or urupā (burial grounds).  Red and Yellow Zones: The trail crosses high-risk areas where known or likely archaeological sites exist. These areas require specific management.  o Concern: Whānau worry about damage to historic sites without strong protections during construction.  Cultural Monitoring: Conditions require cultural monitors during work, but whānau	the deeper importance of protecting whenua, cultural identity, and the
Archaeological Assessment:  1. Not All Heritage Sites Are Known or Registered o The report says that many important sites, like wähi tapu or old settlements, are not officially recorded  1 wish the Commissioner Panel to make the following decision (give details, including the nature of any conditions sought):  Whänau if you dont want this to happen lodge a submission the for is in the comments  First thing they ask for is application number ( LU-2020-112074 ) is what you put in  Any comments (1 OPPOSE THIS BILL)  NO ACCESS FOR WALK WAY  OR COPY N PASTE  High Level points for all documents in the application:  Key Whānau Concerns from All Documents 1. Heritage and Archaeological Concerns (Heritage and Archaeological Assessment & Historic Heritage Management Plan)  Unrecorded Sites at Risk: Not all wähi tapu and heritage sites are fully recorded, and hidden sites could be disturbed.  o Concern: Without detailed surveys, digging or construction could harm sacred places or urupā (burial grounds).  Red and Yellow Zones: The trail crosses high-risk areas where known or likely archaeological sites exist. These areas require specific management.  o Concern: Whānau worry about damage to historic sites without strong protections during construction.  Cultural Monitoring: Conditions require cultural monitors during work, but whānau	relationships tangata whenua have with the land.
1. Not All Heritage Sites Are Known or Registered o The report says that many important sites, like wāhi tapu or old settlements, are not officially recorded  I wish the Commissioner Panel to make the following decision (give details, including the nature of any conditions sought):  Whānau if you dont want this to happen lodge a submission the for is in the comments  First thing they ask for is application number ( LU-2020-112074 ) is what you put in  Any comments ( I OPPOSE THIS BILL) NO ACCESS FOR WALK WAY  OR COPY N PASTE  High Level points for all documents in the application:  Key Whānau Concerns from All Documents 1. Heritage and Archaeological Concerns (Heritage and Archaeological Assessment & Historic Heritage Management Plan)  □ Unrecorded Sites at Risk: Not all wāhi tapu and heritage sites are fully recorded, and hidden sites could be disturbed. o Concern: Without detailed surveys, digging or construction could harm sacred places or urupā (burial grounds).  □ Red and Yellow Zones: The trail crosses high-risk areas where known or likely archaeological sites exist. These areas require specific management. o Concern: Whānau worry about damage to historic sites without strong protections during construction. □ Cultural Monitoring: Conditions require cultural monitors during work, but whānau	Key Points for Opposition Based on Heritage and
o The report says that many important sites, like wähi tapu or old settlements, are not officially recorded  I wish the Commissioner Panel to make the following decision (give details, including the nature of any conditions sought):  Whänau if you dont want this to happen lodge a submission the for is in the comments  First thing they ask for is application number ( LU-2020-112074 ) is what you put in  Any comments ( I OPPOSE THIS BILL)  NO ACCESS FOR WALK WAY  OR COPY N PASTE  High Level points for all documents in the application:  Key Whänau Concerns from All Documents  1. Heritage and Archaeological Concerns (Heritage and Archaeological Assessment & Historic Heritage Management Plan)  Unrecorded Sites at Risk: Not all wähi tapu and heritage sites are fully recorded, and hidden sites could be disturbed.  o Concern: Without detailed surveys, digging or construction could harm sacred places or urupā (burial grounds).  Red and Yellow Zones: The trail crosses high-risk areas where known or likely archaeological sites exist. These areas require specific management.  o Concern: Whänau worry about damage to historic sites without strong protections during construction.	Archaeological Assessment:
old settlements, are not officially recorded  I wish the Commissioner Panel to make the following decision (give details, including the nature of any conditions sought):  Whānau if you dont want this to happen lodge a submission the for is in the comments  First thing they ask for is application number ( LU-2020-112074 ) is what you put in  Any comments ( I OPPOSE THIS BILL)  NO ACCESS FOR WALK WAY  OR COPY N PASTE  High Level points for all documents in the application:  Key Whānau Concerns from All Documents  1. Heritage and Archaeological Concerns (Heritage and Archaeological Assessment & Historic Heritage Management Plan)  Unrecorded Sites at Risk: Not all wāhi tapu and heritage sites are fully recorded, and hidden sites could be disturbed.  o Concern: Without detailed surveys, digging or construction could harm sacred places or urupā (burial grounds).  Red and Yellow Zones: The trail crosses high-risk areas where known or likely archaeological sites exist. These areas require specific management.  o Concern: Whānau worry about damage to historic sites without strong protections during construction.  Cultural Monitoring: Conditions require cultural monitors during work, but whānau	1. Not All Heritage Sites Are Known or Registered
I wish the Commissioner Panel to make the following decision (give details, including the nature of any conditions sought):  Whānau if you dont want this to happen lodge a submission the for is in the comments  First thing they ask for is application number ( LU-2020-112074 ) is what you put in  Any comments ( I OPPOSE THIS BILL)  NO ACCESS FOR WALK WAY  OR COPY N PASTE  High Level points for all documents in the application:  Key Whānau Concerns from All Documents 1. Heritage and Archaeological Concerns (Heritage and Archaeological Assessment & Historic Heritage Management Plan)  Unrecorded Sites at Risk: Not all wāhi tapu and heritage sites are fully recorded, and hidden sites could be disturbed.  o Concern: Without detailed surveys, digging or construction could harm sacred places or urupā (burial grounds).  Red and Yellow Zones: The trail crosses high-risk areas where known or likely archaeological sites exist. These areas require specific management.  o Concern: Whānau worry about damage to historic sites without strong protections during construction.	o The report says that many important sites, like wāhi tapu or
Notion of any conditions sought):  Whānau if you dont want this to happen lodge a submission the for is in the comments  First thing they ask for is application number ( LU-2020-112074 ) is what you put in  Any comments ( I OPPOSE THIS BILL)  NO ACCESS FOR WALK WAY  OR COPY N PASTE  High Level points for all documents in the application:  Key Whānau Concerns from All Documents  1. Heritage and Archaeological Concerns (Heritage and Archaeological Assessment & Historic Heritage Management Plan)  Unrecorded Sites at Risk: Not all wāhi tapu and heritage sites are fully recorded, and hidden sites could be disturbed.  o Concern: Without detailed surveys, digging or construction could harm sacred places or urupā (burial grounds).  Red and Yellow Zones: The trail crosses high-risk areas where known or likely archaeological sites exist. These areas require specific management.  o Concern: Whānau worry about damage to historic sites without strong protections during construction.  Cultural Monitoring: Conditions require cultural monitors during work, but whānau	old settlements, are not officially recorded
First thing they ask for is application number ( LU-2020-112074 ) is what you put in  Any comments ( I OPPOSE THIS BILL)  NO ACCESS FOR WALK WAY  OR COPY N PASTE  High Level points for all documents in the application:  Key Whānau Concerns from All Documents  1. Heritage and Archaeological Concerns (Heritage and Archaeological Assessment & Historic Heritage Management Plan)  Unrecorded Sites at Risk: Not all wāhi tapu and heritage sites are fully recorded, and hidden sites could be disturbed.  o Concern: Without detailed surveys, digging or construction could harm sacred places or urupā (burial grounds).  Red and Yellow Zones: The trail crosses high-risk areas where known or likely archaeological sites exist. These areas require specific management.  o Concern: Whānau worry about damage to historic sites without strong protections during construction.  Cultural Monitoring: Conditions require cultural monitors during work, but whānau	
Any comments (I OPPOSE THIS BILL)  NO ACCESS FOR WALK WAY  OR COPY N PASTE  High Level points for all documents in the application:  Key Whānau Concerns from All Documents  1. Heritage and Archaeological Concerns (Heritage and Archaeological Assessment & Historic Heritage Management Plan)  Unrecorded Sites at Risk: Not all wāhi tapu and heritage sites are fully recorded, and hidden sites could be disturbed.  o Concern: Without detailed surveys, digging or construction could harm sacred places or urupā (burial grounds).  Red and Yellow Zones: The trail crosses high-risk areas where known or likely archaeological sites exist. These areas require specific management.  o Concern: Whānau worry about damage to historic sites without strong protections during construction.  Cultural Monitoring: Conditions require cultural monitors during work, but whānau	Whānau if you dont want this to happen lodge a submission the for is in the comments
Any comments (I OPPOSE THIS BILL)  NO ACCESS FOR WALK WAY  OR COPY N PASTE  High Level points for all documents in the application:  Key Whānau Concerns from All Documents  1. Heritage and Archaeological Concerns (Heritage and Archaeological Assessment & Historic Heritage Management Plan)  Unrecorded Sites at Risk: Not all wāhi tapu and heritage sites are fully recorded, and hidden sites could be disturbed.  o Concern: Without detailed surveys, digging or construction could harm sacred places or urupā (burial grounds).  Red and Yellow Zones: The trail crosses high-risk areas where known or likely archaeological sites exist. These areas require specific management.  o Concern: Whānau worry about damage to historic sites without strong protections during construction.  Cultural Monitoring: Conditions require cultural monitors during work, but whānau	
NO ACCESS FOR WALK WAY  OR COPY N PASTE  High Level points for all documents in the application:  Key Whānau Concerns from All Documents  1. Heritage and Archaeological Concerns (Heritage and Archaeological Assessment & Historic Heritage Management Plan)  Unrecorded Sites at Risk: Not all wāhi tapu and heritage sites are fully recorded, and hidden sites could be disturbed.  o Concern: Without detailed surveys, digging or construction could harm sacred places or urupā (burial grounds).  Red and Yellow Zones: The trail crosses high-risk areas where known or likely archaeological sites exist. These areas require specific management.  o Concern: Whānau worry about damage to historic sites without strong protections during construction.  Cultural Monitoring: Conditions require cultural monitors during work, but whānau	First thing they ask for is application number (LU-2020-112074) is what you put in
NO ACCESS FOR WALK WAY  OR COPY N PASTE  High Level points for all documents in the application:  Key Whānau Concerns from All Documents  1. Heritage and Archaeological Concerns (Heritage and Archaeological Assessment & Historic Heritage Management Plan)  Unrecorded Sites at Risk: Not all wāhi tapu and heritage sites are fully recorded, and hidden sites could be disturbed.  o Concern: Without detailed surveys, digging or construction could harm sacred places or urupā (burial grounds).  Red and Yellow Zones: The trail crosses high-risk areas where known or likely archaeological sites exist. These areas require specific management.  o Concern: Whānau worry about damage to historic sites without strong protections during construction.  Cultural Monitoring: Conditions require cultural monitors during work, but whānau	
OR COPY N PASTE  High Level points for all documents in the application:  Key Whānau Concerns from All Documents  1. Heritage and Archaeological Concerns (Heritage and Archaeological Assessment & Historic Heritage Management Plan)  Unrecorded Sites at Risk: Not all wāhi tapu and heritage sites are fully recorded, and hidden sites could be disturbed.  o Concern: Without detailed surveys, digging or construction could harm sacred places or urupā (burial grounds).  Red and Yellow Zones: The trail crosses high-risk areas where known or likely archaeological sites exist. These areas require specific management.  o Concern: Whānau worry about damage to historic sites without strong protections during construction.  Cultural Monitoring: Conditions require cultural monitors during work, but whānau	Any comments ( I OPPOSE THIS BILL)
High Level points for all documents in the application:  Key Whānau Concerns from All Documents  1. Heritage and Archaeological Concerns (Heritage and Archaeological Assessment & Historic Heritage Management Plan)  Unrecorded Sites at Risk: Not all wāhi tapu and heritage sites are fully recorded, and hidden sites could be disturbed.  o Concern: Without detailed surveys, digging or construction could harm sacred places or urupā (burial grounds).  Red and Yellow Zones: The trail crosses high-risk areas where known or likely archaeological sites exist. These areas require specific management.  o Concern: Whānau worry about damage to historic sites without strong protections during construction.  Cultural Monitoring: Conditions require cultural monitors during work, but whānau	NO ACCESS FOR WALK WAY
High Level points for all documents in the application:  Key Whānau Concerns from All Documents  1. Heritage and Archaeological Concerns (Heritage and Archaeological Assessment & Historic Heritage Management Plan)  Unrecorded Sites at Risk: Not all wāhi tapu and heritage sites are fully recorded, and hidden sites could be disturbed.  o Concern: Without detailed surveys, digging or construction could harm sacred places or urupā (burial grounds).  Red and Yellow Zones: The trail crosses high-risk areas where known or likely archaeological sites exist. These areas require specific management.  o Concern: Whānau worry about damage to historic sites without strong protections during construction.  Cultural Monitoring: Conditions require cultural monitors during work, but whānau	
Key Whānau Concerns from All Documents  1. Heritage and Archaeological Concerns (Heritage and Archaeological Assessment & Historic Heritage Management Plan)  Unrecorded Sites at Risk: Not all wāhi tapu and heritage sites are fully recorded, and hidden sites could be disturbed.  o Concern: Without detailed surveys, digging or construction could harm sacred places or urupā (burial grounds).  Red and Yellow Zones: The trail crosses high-risk areas where known or likely archaeological sites exist. These areas require specific management.  o Concern: Whānau worry about damage to historic sites without strong protections during construction.  Cultural Monitoring: Conditions require cultural monitors during work, but whānau	OR COPY N PASTE
Key Whānau Concerns from All Documents  1. Heritage and Archaeological Concerns (Heritage and Archaeological Assessment & Historic Heritage Management Plan)  Unrecorded Sites at Risk: Not all wāhi tapu and heritage sites are fully recorded, and hidden sites could be disturbed.  o Concern: Without detailed surveys, digging or construction could harm sacred places or urupā (burial grounds).  Red and Yellow Zones: The trail crosses high-risk areas where known or likely archaeological sites exist. These areas require specific management.  o Concern: Whānau worry about damage to historic sites without strong protections during construction.  Cultural Monitoring: Conditions require cultural monitors during work, but whānau	
1. Heritage and Archaeological Concerns (Heritage and Archaeological Assessment & Historic Heritage Management Plan)  Unrecorded Sites at Risk: Not all wāhi tapu and heritage sites are fully recorded, and hidden sites could be disturbed.  o Concern: Without detailed surveys, digging or construction could harm sacred places or urupā (burial grounds).  Red and Yellow Zones: The trail crosses high-risk areas where known or likely archaeological sites exist. These areas require specific management.  o Concern: Whānau worry about damage to historic sites without strong protections during construction.  Cultural Monitoring: Conditions require cultural monitors during work, but whānau	High Level points for all documents in the application:
Historic Heritage Management Plan)  Unrecorded Sites at Risk: Not all wāhi tapu and heritage sites are fully recorded, and hidden sites could be disturbed.  o Concern: Without detailed surveys, digging or construction could harm sacred places or urupā (burial grounds).  Red and Yellow Zones: The trail crosses high-risk areas where known or likely archaeological sites exist. These areas require specific management.  o Concern: Whānau worry about damage to historic sites without strong protections during construction.  Cultural Monitoring: Conditions require cultural monitors during work, but whānau	Key Whānau Concerns from All Documents
□ Unrecorded Sites at Risk: Not all wāhi tapu and heritage sites are fully recorded, and hidden sites could be disturbed.  o Concern: Without detailed surveys, digging or construction could harm sacred places or urupā (burial grounds).  □ Red and Yellow Zones: The trail crosses high-risk areas where known or likely archaeological sites exist. These areas require specific management.  o Concern: Whānau worry about damage to historic sites without strong protections during construction.  □ Cultural Monitoring: Conditions require cultural monitors during work, but whānau	1. Heritage and Archaeological Concerns (Heritage and Archaeological Assessment &
hidden sites could be disturbed.  o Concern: Without detailed surveys, digging or construction could harm sacred places or urupā (burial grounds).  Red and Yellow Zones: The trail crosses high-risk areas where known or likely archaeological sites exist. These areas require specific management.  o Concern: Whānau worry about damage to historic sites without strong protections during construction.  Cultural Monitoring: Conditions require cultural monitors during work, but whānau	Historic Heritage Management Plan)
o Concern: Without detailed surveys, digging or construction could harm sacred places or urupā (burial grounds).  Red and Yellow Zones: The trail crosses high-risk areas where known or likely archaeological sites exist. These areas require specific management.  o Concern: Whānau worry about damage to historic sites without strong protections during construction.  Cultural Monitoring: Conditions require cultural monitors during work, but whānau	☐ Unrecorded Sites at Risk: Not all wāhi tapu and heritage sites are fully recorded, and
places or urupā (burial grounds).  Red and Yellow Zones: The trail crosses high-risk areas where known or likely archaeological sites exist. These areas require specific management.  o Concern: Whānau worry about damage to historic sites without strong protections during construction.  Cultural Monitoring: Conditions require cultural monitors during work, but whānau	hidden sites could be disturbed.
□ Red and Yellow Zones: The trail crosses high-risk areas where known or likely archaeological sites exist. These areas require specific management.  o Concern: Whānau worry about damage to historic sites without strong protections during construction.  □ Cultural Monitoring: Conditions require cultural monitors during work, but whānau	o Concern: Without detailed surveys, digging or construction could harm sacred
archaeological sites exist. These areas require specific management.  o Concern: Whānau worry about damage to historic sites without strong protections during construction.  Cultural Monitoring: Conditions require cultural monitors during work, but whānau	places or urupā (burial grounds).
o Concern: Whānau worry about damage to historic sites without strong protections during construction.   Cultural Monitoring: Conditions require cultural monitors during work, but whānau	☐ Red and Yellow Zones: The trail crosses high-risk areas where known or likely
protections during construction.   Cultural Monitoring: Conditions require cultural monitors during work, but whānau	archaeological sites exist. These areas require specific management.
☐ Cultural Monitoring: Conditions require cultural monitors during work, but whānau	o Concern: Whānau worry about damage to historic sites without strong
	protections during construction.
may want more clarity on their role.	☐ Cultural Monitoring: Conditions require cultural monitors during work, but whānau
	may want more clarity on their role.











o Concern: Whānau need confidence that their cultural voices will be prioritized
on the ground.
2. Cultural Impact Concerns (Cultural Impact Assessment)
☐ Limited Detail: The report takes a high-level approach and doesn't fully address
impacts to specific sites or hapū.
o Concern: Whānau may feel their history and cultural values have not been
fully considered.
☐ Trust in Representation: The authors claim strong local connections, but some
whānau may question whether all voices were heard.
o Concern: Whānau want assurance that local hapū, marae, and iwi
representatives fully endorse the process.
3. Environmental Concerns (Ecological and Heritage Management Reports)
☐ Damage to Ecosystems: Foot traffic, construction, and new public access could harm
native bush, waterways, and wildlife.
o Concern: These changes may affect kai gathering, water quality, and mauri
(life force) of the land.
☐ Lack of Detailed Plans: While mitigation is mentioned, whānau may question how
well these measures will protect sensitive environments.
o Concern: Whānau want clear and enforceable plans to avoid permanent
damage.
4. Recreational and Social Concerns (Social & Recreational Impact Assessments)
☐ Loss of Kai Gathering and Hunting Access: The trail may disrupt traditional areas
for hunting, fishing, and gathering.
o Concern: Whānau may lose access or face competition for these resources
from increased public use.
☐ Health and Safety Risks: Visitors unfamiliar with the whenua may create risks or
wander into unsafe, culturally sensitive areas.
o Concern: Whānau worry about accidents and harm to people and the land.
☐ Increased Foot Traffic: More visitors could cause environmental wear and damage,
such as erosion or rubbish.
o Concern: This could harm both cultural and natural values of the whenua.
5. Consultation and Engagement Concerns (Consultation and Engagement Report)
☐ Gaps in Engagement: The report acknowledges not all groups or individuals have









been consulted.
o Concern: Whānau may feel their input was rushed or incomplete.
☐ Pressure to Endorse: The project has strong institutional backing, but whānau may
feel pressured to agree without full information.
o Concern: Whānau need more time and clarity to make informed decisions.
Detailed High Level Points for Individual Sections of the Application
Key Points for Opposition Based on Appendix-10: Cultural Impact Assessment:
1. Concerns About the Author's Credibility
o The report was prepared by Pahou and Associates Ltd, a company claiming
familiarity with the area and iwi relationships. However, the document lacks
evidence of deep consultation with all affected whanau, hapū, and iwi.
o Concern: Whānau may feel their voices, cultural views, or concerns are not
properly represented or prioritized in this assessment.
2. Limited Detail on Specific Cultural Impacts
o The author acknowledges that the report does not go into detail about the
cultural impacts on specific sites due to the size of the project (400 land
blocks, multiple iwi/hapū).
o Concern: This lack of detailed cultural assessment raises the risk of
significant wāhi tapu or sacred sites being overlooked or poorly protected
3. Focus on Economic Outcomes Over Tangata Whenua Values
o The report highlights economic and tourism opportunities, such as attracting
visitors and creating cultural showcases.
o Concern: Whānau may feel the emphasis on economic benefits undermines
the deeper importance of protecting whenua, cultural identity, and the
relationships tangata whenua have with the land.
Key Points for Opposition Based on Heritage and

1. Not All Heritage Sites Are Known or Registered o The report says that many important sites, like wāhi tapu or

old settlements, are not officially recorded

Archaeological Assessment:

3. Please indicate:	
I wish to speak at the Hearing in support of my submission	No











Would you consider presenting a joint case with others who have made a	No
similar submission?	

4. Confirmation	
Are you submitting this form on behalf of another person?	No
I confirm that all the above details are correct	TRUE











## Te Ara Tipuna Trail Application

Under Section 96 of the Resource Management Act 1991.

All information provided in your submission is available to the public (on request).

Submissions must be lodged before 5pm Friday 7 February 2025.

You can email your submission to: notifiedRC@gdc.govt.nz

LODGING INFORMATION		
	Reference Number	RCS250135562
	Submitted on	2025-01-22T13:57:49.768895+13:00

1. PERSON MAKING SUBMISSION			
Name in full	Carrington		Oriana
	Surname		First Name
7 Kohekohe Place, Pukete, Hamilton 3200			
Address			
0212012302		6.40212	2E+11
Mobile Other phone			
orianacarringtonnz@gmail.com			
Email address			

2. SUBMISSION ON			
Application Number	Gisborne District Council: LU-2023-112074-00; DL-2023-112075-00; LR-2023-112076-00; LL-2023-112077-00; LV-2023-112078-00 Bay of Plenty Regional Council: RM23-0508-AP  Ōpōtiki District Council: RC2024-04		
Name of Applicant	Te Ara Tipuna Trail Charitable Trust		
Type of Resource Consent applied for		Land Use, Discharge to Land, Land Disturbance, Land Use - Vegetation	
Brief description of proposed activity		Construction & use of a shared tr South) round to Opotiki (in the Nor	`
Position on application			oppose











#### NO ACCESS FOR WALK WAY

The reasons for making my submission are (briefly describe the reasons for your views:

Recreational and Social Concerns (Social & Recreational Impact Assessments)

- Loss of Kai Gathering and Hunting Access: The trail may disrupt traditional areas for hunting, fishing, and gathering.

Concern: Whānau may lose access or face competition for these resources from increased public use.

Health and Safety Risks: Visitors unfamiliar with the whenua may create risks or wander into unsafe, culturally sensitive areas.

Concern: Whānau worry about accidents and harm to people and the land.

-Increased Foot Traffic: More visitors could cause environmental wear and damage, such as erosion or rubbish.

I wish the Commissioner Panel to make the following decision (give details, including the nature of any conditions sought):

Decline the Te Ara Tipuna Trail proposal

3. Please indicate:	
I wish to speak at the Hearing in support of my submission	Yes
Would you consider presenting a joint case with others who have made a similar submission?	Yes

4. Confirmation	
Are you submitting this form on behalf of another person?	No
I confirm that all the above details are correct	TRUE















## Te Ara Tipuna Trail Application

Under Section 96 of the Resource Management Act 1991.

All information provided in your submission is available to the public (on request).

Submissions must be lodged before 5pm Friday 7 February 2025.

You can email your submission to: notifiedRC@gdc.govt.nz

LODGING INFORMATION		
	Reference Number	RCS250136344
	Submitted on	2025-01-22T18:39:20.3163221+13:00

	1. PERSON MAKING SUBMISSION			
	Name in full	TAKARUA		Tracey
		Surname		First Name
108 Huxley Road, Outer Kaiti, Gisborne 4010				
Address				
Mobile Other phor		ne		
Tracey.whakataka@gmail.com				
	Email address			

2. SUBMISSION ON			
Application Number	Gisborne District Council: LU-2023-112074-00; DL-2023-112075-00; LR-2023-112076-00; LL-2023-112077-00; LV-2023-112078-00  Bay of Plenty Regional Council: RM23-0508-AP  Ōpōtiki District Council: RC2024-04		
Name of Applicant	Te Ara Tipuna Trail Charitable Trust		
Type of Resource Consent applied for		Land Use, Discharge to Land, Land Use - Lake/Riverbed, Land Disturbance, Land Use - Vegetation Clearance	
Brief description of proposed activity		Construction & use of a shared tr South) round to Opotiki (in the Nor	`
Position on application			oppose









I oppose the the application in full, submitted resource consent to use

- 1) Paper roads that GDC should be giving back to the mana whenua
- 2) unused land especially those Maori Land blocks

The reasons for making my submission are (briefly describe the reasons for your views:

- 1) GDC do not look after culturally significant whenua that they have under their control already, such as Hateaa-Rangi Domain or the whenua taken for the Habour Board (Waima) which should have been returned to mana whenua.
- 2) GDC do not hold mana whenua over the whenua in question
- 3) GDC do not do their due diligence with regard to Maori Whenua. Total disregard for the historical significance of Hatea-a-Rangi Domain.
- 4) there are a number of waahi tapu along the proposed route. These waahi tapu are not all listed with Heritage NZ as such. And because they are not officially recognised will not be considered a sacred place for this resource consent.
- 5) I do not want the waterways paru from the visitors entering remote spots. Te Ara Tipua not GDC can give a guarantee visitors will be clean.
- 6) I have ties to several blocks along the proposed route. Even whenua that is no longer in my whanau name still holds significance. Too much land has been lost and enough is enough.
- 7) GDC have sold of land for unpaid rates, another example of whanau being displaced from land that once was theirs.
- 8) Whanau/Mana Whenua have dreams and aspirations of their own whenua, so give the land back GDC and let them get on with it.
- 9) Enough land has been taken, and now Te Ara Tipua & GDC want to contribute to more land being taken and used by others.
- 10) Tuatini Township whenua is still a hot topic, a fight we continue to fight to abolish perpetual leases.
- 11) GDC didnt do a very good job with resource consents for the Logging industry. Lack of che ks and balance of skid sites contributed to the devastating & distructive slash that came down during Cyclone Gabrielle.









- 12) GDC do not provide protection of the whenua under their control.
- 13) I do not have confidence in Te Ara Tipua, after the debarcle at TRONP AGM and the conflicts of interest.
- 14) I do not have confidence in GDC to do whats right. I have seen that with the clean up of leases that they undertook, which included the Hatea-a-Rangi domain. This whenua lease of the reservation remains out of the hands of the original owners for another number of years. There was no review of the years of use of the whenua which occurred on an expired lease.

I wish the Commissioner Panel to make the following decision (give details, including the nature of any conditions sought):

Decline the resource consent for Te Ara Tipua to build this track.

Give back the whenua eg paper roads, habour board etc back to mana whenua.

Hatea a rangi domain to return to mana whenua via co-governance to self-governance. Wh8ch is what was recommended but not put into the final wording.

GDC to support the kaupapa to abolish perpetual leases along the East Coast.

GDC to fight to help fix SH35.

3. Please indicate:	
I wish to speak at the Hearing in support of my submission	No
Would you consider presenting a joint case with others who have made a similar submission?	Yes

4. Confirmation	
Are you submitting this form on behalf of another person?	No
I confirm that all the above details are correct	TRUE







# THIS PAGE HAS BEEN **INTENTIONALLY LEFT BLANK**















## Te Ara Tipuna Trail Application

Under Section 96 of the Resource Management Act 1991.

All information provided in your submission is available to the public (on request).

Submissions must be lodged before 5pm Friday 7 February 2025.

You can email your submission to: notifiedRC@gdc.govt.nz

LODGING INFORMATION	
Reference Number	RCS250136452
Submitted on	2025-01-22T20:28:52.2213844+13:00

1. PERSON MAKING SUBMISSION			
Name in full	Robertson-Maraki		Vanessa
	Surname		First Name
10057D State Highway 35, RD 3, Opotiki 3199			
Address			
027 224 7551			
Mobile Other phone			
chelahkendall97@gmail.com			
Email address			

2. SUBMISSION ON				
Application Number	Gisborne District Council: LU-2023-112074-00; DL-2023-112075-00; LR-2023-112076-00; LL-2023-112077-00; LV-2023-112078-00  Bay of Plenty Regional Council: RM23-0508-AP  Ōpōtiki District Council: RC2024-04			
Name of Applicant	Te Ara Tipuna Trail Charitable Trust			
Type of Resource Consent applied for		Land Use, Discharge to Land, Land Disturbance, Land Use - Vegetation		
Brief description of proposed activity		Construction & use of a shared trail from Makorori (in the South) round to Opotiki (in the North of the East Coast)		
Position on application			oppose	











I appose the stage 1 of Te Ara Tipuna Trail

The reasons for making my submission are (briefly describe the reasons for your views:

My Father Alick Johnstone Robertson the land owner of land lot 10057d was sent a letter about the Te Ara Tipuna Trail in November 2023, unfortunately he passed away in 2022 so is unable to speak on his behalf. He would strongly oppose to this project. I also oppose the Te Ara Tipuna Trail

I wish the Commissioner Panel to make the following decision (give details, including the nature of any conditions sought):

Terminate the Te Ara Tipuna Trail imediately

3. Please indicate:	
I wish to speak at the Hearing in support of my submission	No
Would you consider presenting a joint case with others who have made a similar submission?	No

4. Confirmation	
Are you submitting this form on behalf of another person?	No
I confirm that all the above details are correct	TRUE















## Te Ara Tipuna Trail Application

Under Section 96 of the Resource Management Act 1991.

All information provided in your submission is available to the public (on request).

Submissions must be lodged before 5pm Friday 7 February 2025.

You can email your submission to: notifiedRC@gdc.govt.nz

LODGING INFORMATION			
Reference Number		RCS250136453	
	Submitted on	2025-01-22T20:29:20.3900009+13:00	

1. PERSON MAKING SUBMISSION			
Name in full	Hutley		Kendall
	Surname		First Name
10057D State Highway 35, RD 3, Opotiki 3199			
Address			
0225118923			
Mobile Other phone			
Kendallhutley22@gmail.com			
Email address			

2. SUBMISSION O	N		
Application Number	Gisborne District Council: LU-2023-112074-00; DL-2023-112075-00; LR-2023-112076-00; LL-2023-112077-00; LV-2023-112078-00  Bay of Plenty Regional Council: RM23-0508-AP  Ōpōtiki District Council: RC2024-04		
Name of Applicant	Te Ara Tipuna Trail Charitable Trust		
Type of Resource Consent applied for		Land Use, Discharge to Land, Land Use - Lake/Riverbed, Land Disturbance, Land Use - Vegetation Clearance	
Brief description of proposed activity		Construction & use of a shared trail from Makorori (in the South) round to Opotiki (in the North of the East Coast)	
Position on application			oppose











I oppose stage one of te Ara tipuna trail.

The reasons for making my submission are (briefly describe the reasons for your views:

My grandfather was sent a letter about the te ara tipuna trail but unfortunately he passed away on 2022 so he is unable to speak out about his land on his behalf which he would strongly oppose of this project. Also I personally oppose this project.

I wish the Commissioner Panel to make the following decision (give details, including the nature of any conditions sought):

Terminate te ara tipuna trail immediately

3. Please indicate:	
I wish to speak at the Hearing in support of my submission	No
Would you consider presenting a joint case with others who have made a similar submission?	No

4. Confirmation		
Are you submitting this form on behalf of another person?	No	
I confirm that all the above details are correct	TRUE	















## Te Ara Tipuna Trail Application

Under Section 96 of the Resource Management Act 1991.

All information provided in your submission is available to the public (on request).

Submissions must be lodged before 5pm Friday 7 February 2025.

You can email your submission to: notifiedRC@gdc.govt.nz

	LODGING INFORMATION		
Reference Number		RCS250136454	
	Submitted on	2025-01-22T20:29:22.7425896+13:00	

1. PERSON MAKING SUBMISSION			
Name in full	Maraki		Darryl
	Surname		First Name
10057D State Highway 35, RD 3, Opotiki 3199			
Address			
0223760260			
Mobile Other phone			ne
marakidarryl@gmail.com			
Email address			

2. SUBMISSION ON				
Application Number	Gisborne District Council: LU-2023-112074-00; DL-2023-112075-00; LR-2023-112076-00; LL-2023-112077-00; LV-2023-112078-00  Bay of Plenty Regional Council: RM23-0508-AP			
Name of Applicant	Öpötiki District Council: RC2024-04         Te Ara Tipuna Trail Charitable Trust			
Type of Resource Consent applied for		Land Use, Discharge to Land, Land Disturbance, Land Use - Vegetation		
Brief description of proposed activity		Construction & use of a shared tr South) round to Opotiki (in the Nor		
Position on application			oppose	











I oppose Stage 1 of Te Ara Tipuna Trail.

The reasons for making my submission are (briefly describe the reasons for your views:

My father inlaw was sent a letter in the mail regaurding Te Are Tipuna trail and to submit wither he consents or opposes this project, he has been decesed since 2022. He would strongly oppose to this project stretching across his whenua of land lot 10057D, it is our job as his next of kin to step up and protect our land. I also oppose to Te Ara Tipuna Trail.

I wish the Commissioner Panel to make the following decision (give details, including the nature of any conditions sought):

Terminate Te Ara Tipuna Trail immediately.

3. Please indicate:	
I wish to speak at the Hearing in support of my submission	No
Would you consider presenting a joint case with others who have made a similar submission?	No

4. Confirmation	
Are you submitting this form on behalf of another person?	No
I confirm that all the above details are correct	TRUE















## Te Ara Tipuna Trail Application

Under Section 96 of the Resource Management Act 1991.

All information provided in your submission is available to the public (on request).

Submissions must be lodged before 5pm Friday 7 February 2025.

You can email your submission to: notifiedRC@gdc.govt.nz

LODGING INFORMATION	
Reference Number	RCS250136556
Submitted on	2025-01-22T21:49:06.7148228+13:00

1. PERSON MAKING SUBMISSION			
Name in full	Matthews		Donna-Marly
	Surname		First Name
6121D State High	6121D State Highway 35, RD 3, Opotiki 3199		
Address			
0275776949			
Mobile Other phone			
marlymatthewsmm13@gmail.com			
Email address			

2. SUBMISSION O	N		
Application Number	Gisborne District Council: LU-2023-112074-00; DL-2023-112075-00; LR-2023-112076-00; LL-2023-112077-00; LV-2023-112078-00 Bay of Plenty Regional Council: RM23-0508-AP  Ōpōtiki District Council: RC2024-04		
Name of Applicant	Te Ara Tipuna Trail Charitable Trust		
Type of Resource Cons	Consent applied for Land Use, Discharge to Land, Land Use - Lake/Riverbed, Land Disturbance, Land Use - Vegetation Clearance		
Brief description of pro	Construction & use of a shared trail from Makorori (in the South) round to Opotiki (in the North of the East Coast)		· ·
Position on application	n		oppose











I oppose the application

The reasons for making my submission are (briefly describe the reasons for your views:

I dont support this

I wish the Commissioner Panel to make the following decision (give details, including the nature of any conditions sought):

My home is on this trail and i dont want strangers going in and out of my section

3. Please indicate:	
I wish to speak at the Hearing in support of my submission	No
Would you consider presenting a joint case with others who have made a similar submission?	No

4. Confirmation	
Are you submitting this form on behalf of another person?	No
I confirm that all the above details are correct	TRUE















## Te Ara Tipuna Trail Application

Under Section 96 of the Resource Management Act 1991.

All information provided in your submission is available to the public (on request).

Submissions must be lodged before 5pm Friday 7 February 2025.

You can email your submission to: notifiedRC@gdc.govt.nz

LODGING INFORMATION		
Reference Number	RCS250137482	
Submitted on	2025-01-23T12:04:13.7016531+13:00	

1. PERSON MAKING SUBMISSION			
Name in full	Te Kani		Uma
	Surname		First Name
367 Clifford Street, Mangapapa, Gisborne 4010			
Address			
Mobile Other phone			
utekani@gmail.com			
Email address			

2. SUBMISSION O	N		
Application Number	Gisborne District Council: LU-2023-112074-00; DL-2023-112075-00; LR-2023-112076-00; LL-2023-112077-00; LV-2023-112078-00  Bay of Plenty Regional Council: RM23-0508-AP  Ōpōtiki District Council: RC2024-04		
Name of Applicant	Te Ara Tipuna Trail Charitable Trust		
Type of Resource Cons	Land Use, Discharge to Land, Land Use - Lake/Riverbed, Land Use - Vegetation Clearance		
Brief description of proposed activity  Construction & use of a shared trail from Makorori ( South) round to Opotiki (in the North of the East Coast)		`	
Position on application	٦		oppose











I am writing this submission as Chairman on behalf of the Pouawa A1 Trust. The Trust opposes the application.

The reasons for making my submission are (briefly describe the reasons for your views:

The Pouawa A1 Trust opposes the Te Ara Tipuna Trail coming on to our Māori land block - Pouawa A1 at Tatapouri, as proposed in the application and shown on the applicant's map.

I wish the Commissioner Panel to make the following decision (give details, including the nature of any conditions sought):

The Pouawa A1 Trust recommends that the Gisborne District Council denies consent for the construction of the trail.

3. Please indicate:	
I wish to speak at the Hearing in support of my submission	No
Would you consider presenting a joint case with others who have made a similar submission?	No

4. Confirmation	
Are you submitting this form on behalf of another person?	No
I confirm that all the above details are correct	True















## Te Ara Tipuna Trail Application

Under Section 96 of the Resource Management Act 1991.

All information provided in your submission is available to the public (on request).

Submissions must be lodged before 5pm Friday 7 February 2025.

You can email your submission to: notifiedRC@gdc.govt.nz

LODGING INFORMATION			
	Reference Number	RCS250137711	
Submitted on		2025-01-23T13:19:56.7600974+13:00	

1. PERSON MAKING SUBMISSION			
Name in full	Edmonds		Moengaroa
	Surname		First Name
70 Sandwich Road, Saint Andrews, Hamilton 3200			
Address	Address		
0212609467			
Mobile Other p			ne
moeedmonds8@gmail.com			
Email address			

2. SUBMISSION O	2. SUBMISSION ON		
Application Number	Gisborne District Council: LU-2023-112074-00; DL-2023-112075-00; LR-2023-112076-00; LL-2023-112077-00; LV-2023-112078-00  Bay of Plenty Regional Council: RM23-0508-AP  Ōpōtiki District Council: RC2024-04		
Name of Applicant	Te Ara Tipuna Trail Charitable Trust		
Type of Resource Cons	sent applied for Land Use, Discharge to Land, Land Use - Lake/Riverbed, Land Disturbance, Land Use - Vegetation Clearance		
Brief description of pro	Construction & use of a shared trail from Makorori (in the South) round to Opotiki (in the North of the East Coast)		
Position on application	oppose		











I absolutely oppose the parts of the application that seeks to cross over our lands at Waikawa, specifically Part Waikawa No 2A, Section 1 (ObjectID - 2070634, ID - 4124886, Affected Surveys - ML 3781).

The reasons for making my submission are (briefly describe the reasons for your views:

This land is the land of my ancestors. My mother who has passed away is a current owner as are her siblings, cousins, nephews, and nieces. I currently have an application in the Maori Land Court to succeed my siblings to her whenua. I have had that application in with the Maori Land Court since January 2003. Once the application is heard, consented to etc, we will be making an application for an occupation order in that area that the Te Ara Tipuna Trail proposes to cross over. Furthermore, I have had discussions with my cousin who is a landowner and also wishes to build a home in this area that the trail proposes to cross over. We will vehemently oppose the trail crossing our whenua.

I wish the Commissioner Panel to make the following decision (give details, including the nature of any conditions sought):

Reject the proposed trail through our whenua at Waikawa No 2A, Section 1 as the owners and beneficiaries intend to build in the proposed area.

3. Please indicate:		
I wish to speak at the Hearing in support of my submission	Yes	
Would you consider presenting a joint case with others who have made a similar submission?	Yes	

4. Confirmation		
Are you submitting this form on behalf of another person?	No	
I confirm that all the above details are correct	True	















## Te Ara Tipuna Trail Application

Under Section 96 of the Resource Management Act 1991.

All information provided in your submission is available to the public (on request).

Submissions must be lodged before 5pm Friday 7 February 2025.

You can email your submission to: notifiedRC@gdc.govt.nz

LODGING INFORMATION			
Reference Number		RCS250137868	
	Submitted on	2025-01-23T14:04:48.0825842+13:00	

1. PERSON	1. PERSON MAKING SUBMISSION		
Name in full	Kira		Sylvia Terangi Marie
	Surname		First Name
12B Valder Place, RD 5, Thames 3575			
Address	Address		
022 5919 489			
Mobile	Mobile Other phone		
sylkira62@gmail.com			
Email address			

2. SUBMISSION ON			
Application Number	Gisborne District Council: LU-2023-112074-00; DL-2023-112075-00; LR-2023-112076-00; LL-2023-112077-00; LV-2023-112078-00  Bay of Plenty Regional Council: RM23-0508-AP		
Name of Applicant	Öpötiki District Council: RC2024-04         Te Ara Tipuna Trail Charitable Trust		
Type of Resource Consent applied for		Land Use, Discharge to Land, Land Disturbance, Land Use - Vegetation	
Brief description of pro	Construction & use of a shared trail from Makorori (in South) round to Opotiki (in the North of the East Coast)		
Position on application	١		oppose











i oppose to the applications where the 'Trail' proposes to cross over our whenua at, Maungaroassssse 1 Section 27 Reserve State Highway 35, the area it proposes to cross over and to run along the beach is under a Reservation Trust and has been set aside as a reserve or Urupa for the exclusive use for the 'URI' (Descendants), of Tatana Wharepapa. At no time do the conditions of the Reservation allow for the use of any other person/s especially the PUBLIC. The site is maintained by the owners and has an active governing body of Trustees, who have recently fenced off the area due to rubbish being dumped in nearby streams, which has been cleared and continues to be monitored by the owners.

#### The reasons for making my submission are (briefly describe the reasons for your views:

The proposed area is for the exclusive use for the 'URI' of Tatana Wharepapa, historically the area is part of the Historical Pa site known as Omaranga, the site was used historically as a 'waahi tapu' as the nearby stream 'Oraka" was used to wash our Tupapaku. The proposed trail will cause damage to the environment as we know it and is also viewed as being culturally insensitive not to mention inappropriate for people/Strangers to walk on our site regarded as 'Waahi Tapu and the Mana of our Tipuna, this use of this area as a proposed trail will be Strongly Objected also.

I wish the Commissioner Panel to make the following decision (give details, including the nature of any conditions sought):

Where the proposal crosses Maungaroal section 27, this will direct impact the ability of owners and beneficiaries to the exclusive use of our whenua as set in the Reserves Act. The cultural report deems our part of the trail as being YELLOW, I along with Landowners and Trustees STRONGLY oppose the rafting of our whenua, as the land is of Significant historical value as a 'Waahi Tapu' it is an historical Pa site, recorded at Heritage NZ. As Trustees, Land-Owner We are the Kaitiaki, guardians of our whenua, we hold this in trust for the use of our whaanau, Mokopuna, and generations to come and we will 'DEFEND' any attempts to wrest our whenua from US.

3. Please indicate:			
I wish to speak at the Hearing in support of my submission	Yes		
Would you consider presenting a joint case with others who have made a similar submission?	Yes		

4. Confirmation	
Are you submitting this form on behalf of another person?	No
I confirm that all the above details are correct	True















## Te Ara Tipuna Trail Application

Under Section 96 of the Resource Management Act 1991.

All information provided in your submission is available to the public (on request).

Submissions must be lodged before 5pm Friday 7 February 2025.

You can email your submission to: notifiedRC@gdc.govt.nz

LODGING INFORMATION			
Reference Number		RCS250138138	
	Submitted on	2025-01-23T15:31:06.8320622+13:00	

1. PERSON	1. PERSON MAKING SUBMISSION		
Name in full	Hynes		Lybia Dorotea Te Apuhau
	Surname		First Name
25 Iles Road, Lyn	nmore, Rotorua 3010		
Address			
0278900605			
Mobile	Obile Other phone		
lyb1amart1n@gmail.com			
Email address			

2. SUBMISSION ON			
Application Number	Gisborne District Council: LU-2023-112074-00; DL-2023-112075-00; LR-2023-112076-00; LL-2023-112077-00; LV-2023-112078-00  Bay of Plenty Regional Council: RM23-0508-AP  Ōpōtiki District Council: RC2024-04		
Name of Applicant	Te Ara Tipuna Trail Charitable Trust		
Type of Resource Consent applied for		Land Use, Discharge to Land, Land Disturbance, Land Use - Vegetation	
Brief description of proposed activity		Construction & use of a shared trail from Makorori (in the South) round to Opotiki (in the North of the East Coast)	
Position on application	٦		oppose











I strongly oppose any sections of the trail that propose crossing over any whenua or running along the beach. This whenua is governed by the Ahu Whenua Trust and Whānau Trust, which actively oversee its care and maintenance, with the owners deeply involved in its preservation and stewardship.

The reasons for making my submission are (briefly describe the reasons for your views:

The Te Ara Tipuna Charitable Trust has lodged an application for multiple resource consents to enable the design and construction of Stage 1 of the Te Ara Tipuna Trail.

The Stage 1 trail is a public walking trail only and runs for approximately 500 kms from Gisborne around the cost to Opotiki. The Trail is proposed to be located across private and multiple owner land blocks, along road corridors, reserves and the coastal margin.

I wish the Commissioner Panel to make the following decision (give details, including the nature of any conditions sought):

I request that the Gisborne District Council withdraw all applications submitted by the Te Ara Tipuna Charitable Trust where the proposed trail crosses, accesses, or exits any part of our whenua. Such proposals directly infringe upon the rights of shareholders and beneficial owners to the exclusive use of our land. As kaitiaki, we hold the responsibility of caring for our whenua on behalf of our whānau, mokopuna, and future generations. This role is undertaken with the utmost belief and sincerity. At no point do we permit or allow any activities to occur on our whenua without our explicit consent or permission. This stance is non-negotiable.

3. Please indicate:				
I wish to speak at the Hearing in support of my submission	No			
Would you consider presenting a joint case with others who have made a similar submission?	No			

4. Confirmation		
Are you submitting this form on behalf of another person?	No	
I confirm that all the above details are correct	True	















## Te Ara Tipuna Trail Application

Under Section 96 of the Resource Management Act 1991.

All information provided in your submission is available to the public (on request).

Submissions must be lodged before 5pm Friday 7 February 2025.

You can email your submission to: notifiedRC@gdc.govt.nz

LODGING INFORMATION		
Reference Number	RCS250138141	
Submitted on	2025-01-23T15:32:09.9002192+13:00	

1. PERSON MAKING SUBMISSION				
Name in full	Te Kani		Shaan	
	Surname		First Name	
57 Valley Road, Mangapapa, Gisborne 4010				
Address				
Mobile Otil		Other pho	ne	
shaantekani@gmail.com				
Email address				

2. SUBMISSION ON			
Application Number	Gisborne District Council: LU-2023-112074-00; DL-2023-112075-00; LR-2023-112076-00; LL-2023-112077-00; LV-2023-112078-00  Bay of Plenty Regional Council: RM23-0508-AP  Ōpōtiki District Council: RC2024-04		
Name of Applicant	Te Ara Tipuna Trail Charitable Trust		
Type of Resource Consent applied for		Land Use, Discharge to Land, Land Disturbance, Land Use - Vegetation	
Brief description of proposed activity		Construction & use of a shared trail from Makorori (in the South) round to Opotiki (in the North of the East Coast)	
Position on application	٦		oppose











I oppose the entire application.

The reasons for making my submission are (briefly describe the reasons for your views:

I oppose the trail being constructed on my whenua - Maori land block Pouawa A1 at Tatapouri, as proposed in the application.

I oppose the trail being constructed along the beach at Whangara.

I wish the Commissioner Panel to make the following decision (give details, including the nature of any conditions sought):

I recommend the council denies consent for this application.

3. Please indicate:		
I wish to speak at the Hearing in support of my submission	No	
Would you consider presenting a joint case with others who have made a	No	
similar submission?		

4. Confirmation	
Are you submitting this form on behalf of another person?	No
I confirm that all the above details are correct	True















## Te Ara Tipuna Trail Application

Under Section 96 of the Resource Management Act 1991.

All information provided in your submission is available to the public (on request).

Submissions must be lodged before 5pm Friday 7 February 2025.

You can email your submission to: notifiedRC@gdc.govt.nz

LODGING INFORMATION		
Reference Number	RCS250138485	
Submitted on	2025-01-23T16:27:14.9848393+13:00	

1. PERSON MAKING SUBMISSION				
Name in full	Wade-Brown		Celia	
	Surname		First Name	
820 Mangatarere Valley Road, RD 1, Carterton 5791				
Address				
0212478360				
Mobile Other phone				
celia.wade-brown@parliament.govt.nz				
Email address				

2. SUBMISSION ON			
Application Number	Gisborne District Council: LU-2023-112074-00; DL-2023-112075-00; LR-2023-112076-00; LL-2023-112077-00; LV-2023-112078-00  Bay of Plenty Regional Council: RM23-0508-AP  Ōpōtiki District Council: RC2024-04		
Name of Applicant	Te Ara Tipuna Trail Charitable Trust		
Type of Resource Consent applied for		Land Use, Discharge to Land, Land Disturbance, Land Use - Vegetation	
Brief description of proposed activity		Construction & use of a shared trail from Makorori (in the South) round to Opotiki (in the North of the East Coast)	
Position on application			support











Strongly support aspects of this project

The reasons for making my submission are (briefly describe the reasons for your views:

As the Green Party MP spokesperson for Tourism and Hospitality I commend the Te Ara Tipuna trail for bringing a sustainable tourism project to life in a culturally and ecologically appropriate way. Indeed, few projects tick all the four wellbeings as well as Te Ara Tipuna does. I really appreciate the decision to publicly notify in today's Fast-track climate as it will ensure long-term support.

As a walker of Te Araroa (in 2017), a cyclist on Tour Aotearoa in 2020 and the Sounds to Sounds in 2023, I know the deep connections walking (and cycling to some extent) the whenua gives us. The Te Ara Tipuna trail also offers economic opportunity to a beautiful but disadvantaged area. I particularly commend the detailed consideration of pekapeka, mokomoko, manu, and ika. The cultural connections and stories and the strong support from Ngāti Porou mean this trail will provide unique insights. I hope many locals and other New Zealanders walk all or part of the trail as well as welcoming international guests. The vision for more monitoring, trapping and planting is excellent.

As well as the active experience, I have spent some years on the Boards of both Te Araroa Trust and Herengaa-Nuku. The recent moves of Te Araroa towards a more regenerative model are also present in this ambitious development. Te Araroa is actively working with iNaturalist, defining a 1km corridor along each region's trail that can help identify more flora and fauna. I'm glad you are finding Herenga-a-Nuku's expertise useful in negotiating with land-owners and making good use of unformed legal (paper) roads.

I wish the Commissioner Panel to make the following decision (give details, including the nature of any conditions sought):

3. Please indicate:		
I wish to speak at the Hearing in support of my submission	No	
Would you consider presenting a joint case with others who have made a similar submission?	No	

4. Confirmation	
Are you submitting this form on behalf of another person?	Yes
I confirm that all the above details are correct	True















## Te Ara Tipuna Trail Application

Under Section 96 of the Resource Management Act 1991.

All information provided in your submission is available to the public (on request).

Submissions must be lodged before 5pm Friday 7 February 2025.

You can email your submission to: notifiedRC@gdc.govt.nz

The Resource Management Act 1991 requires a copy of your submission must be sent to the applicant. For this Resource Consent application, the Gisborne District Council Resource Coordination team will do this for you.

LODGING INFORMATION		
Reference Number	RCS250138676	
Submitted on	2025-01-23T18:06:43.0029351+13:00	

1. PERSON	1. PERSON MAKING SUBMISSION				
Name in full	Macmillan		Kat Sophie		
	Surname		First Name		
25 Arundel Street	, Tauranga 3110				
Address					
021 02392608					
Mobile	Other phone				
kat.macmillan@ic	kat.macmillan@icloud.com				
Email address					

2. SUBMISSION O	N			
Application Number	112076-00; LL-20 Bay of Plenty Reg	Gisborne District Council: LU-2023-112074-00; DL-2023-112075-00; LR-2023-112076-00; LL-2023-112077-00; LV-2023-112078-00 Bay of Plenty Regional Council: RM23-0508-AP  Ōpōtiki District Council: RC2024-04		
Name of Applicant	Te Ara Tipuna Tra	Te Ara Tipuna Trail Charitable Trust		
Type of Resource Cons	ent applied for Land Use, Discharge to Land, Land Use - Lake/Riverbed Disturbance, Land Use - Vegetation Clearance			
Brief description of pro	Construction & use of a share South) round to Opotiki (in the		`	
Position on application	٦		support	











Clearly state which parts of the application you support or oppose or wish to have amended:

I fully support the application to grant consent for a 500km trail. For walking, running and in future cycle and horse riding.

The reasons for making my submission are (briefly describe the reasons for your views:

I belong to a number of running clubs and am a keen trail runner. I know so many trail runners who live in the BOP region who would use this trail regularly for distance running and also many keen hikers who would love this. It would be a huge drawcard for the Eastern Bay and Tairawhiti tourism as people would visit this trail to run and hike from all over the world. The Strava running community is huge and the word would spread quickly about this trail through the trail running local, national and global community. This would bring economy into the east cape.

I wish the Commissioner Panel to make the following decision (give details, including the nature of any conditions sought):

I wish you all the success with building this trail. Good luck!

3. Please indicate:					
I wish to speak at the Hearing in support of my submission	No				
Would you consider presenting a joint case with others who have made a similar submission?	No				

4. Confirmation	
Are you submitting this form on behalf of another person?	No
I confirm that all the above details are correct	True









# Resource Consent Application

Form 13 Under Section 96 of the Resource Management Act 1991.



1. Person making submission			
Name in full: MACKI	Company and the second		thew
Surname: Address:		First Name(s)	
24a Glads No. Street/Road	stone Road		Inner City
Gr	sborne		4010
Town/City	2 2	Other phone:	Postcode
Mobile: 027 86°			N/A
Email: neil, m, mac	kie 1 @ gmail. co	m	
2. Submission on			
Application No:			
Name of applicant: Te A	ra Tipuna C	haritable To	fust
Type of resource consent applied for	: [18] [18] [18] [18] [18] [18] [18] [18]		
Brief description of proposed activity	0 1	1	
			plication (neither support or oppose)
Clearly state which parts of the appli			
General Suppremote areas mo	one active? an connected)	d producti	ve,
The reasons for making my submiss	sion are (briefly describe the	reasons for your views,	attach further pages if necessary):
1, To show, supp			
1, 10 show, supp	ort	- Fature	account he kent
2. To urge that	rea tape ad	MINCELLONG	processes be kept
to a minimum	so that costs	. In those a	reas are not
significant,	The costs of	forming the	trail itself will be
huge, but appear	alsas a Very n	vorthwldile pr	trail itself will be roject for the
long term stuture	end the East	Const.	
		Allerant Control of State	
Office use only Received date:		port Oppose	W.T.B H N.B.H

Granting Stage 1 application so as soon as possible so that the trail construction can commence and be completed  (a) before us older rate payers miss out an enjoying it!  — And before some other District creates something similar before we do. Time is of the assence.  Please tick:  I wish to speak at the hearing in support of my submission  Would you consider presenting a joint case with others who have made a similar submission?  I do not wish to speak at the hearing in support of my submission  3. Signature  Signature of person making submission or person authorised to sign on behalf of submitter  Madde Lie  Postal address of person making submission (if different from previous page):  Some as an page 1.  Name and phone number (if different from previous page):  Contact person:  Mobile:  Email:	Please tick:  I wish to speak at the hearing in support of my submission  Would you consider presenting a joint case with others who have made a similar submission?  Yes No  do not wish to speak at the hearing in support of my submission  3. Signature  Signature of person making submission or person authorised to sign on behalf of submitter  Date: 10/1/2015  Postal address of person making submission (if different from previous page):	I wish the Gisbor	ne District Council to ma	ike the following decisio	n (give details, including th	ne nature of any condi	tions sought):
Please tick:    I wish to speak at the hearing in support of my submission   Would you consider presenting a joint case with others who have made a similar submission?   Yes No     I wish to speak at the hearing in support of my submission?   Yes No     I wish to speak at the hearing in support of my submission?   Yes No     I wish to speak at the hearing in support of my submission?   Yes No     I wish to speak at the hearing in support of my submission?   Yes No     I wish to speak at the hearing in support of my submission?   Yes No     I wish to speak at the hearing in support of my submission?   Yes No     I wish to speak at the hearing in support of my submission?   Yes No     I wish to speak at the hearing in support of my submission?   Date:   I o / I / 2015   Name and phone number (if different from previous page):   Contact person:   Name and phone number (if different from previous page):   Other phone:   Name and phone number (if different from previous page):   Other phone:   Name and phone number (if different from previous page):   Name and phone number (if different from previous page):   Name and phone number (if different from previous page):   Name and phone number (if different from previous page):   Name and phone number (if different from previous page):   Name and phone number (if different from previous page):   Name and phone number (if different from previous page):   Name and phone number (if different from previous page):   Name and phone number (if different from previous page):   Name and phone number (if different from previous page):   Name and phone number (if different from previous page):   Name and phone number (if different from previous page):   Name and phone number (if different from previous page):   Name and phone number (if different from previous page):   Name and phone number (if different from previous page):   Name and phone number (if different from previous page):   Name and phone number (	Please tick:  I wish to speak at the hearing in support of my submission  Would you consider presenting a joint case with others who have made a similar submission?  Yes No  do not wish to speak at the hearing in support of my submission  3. Signature  Signature of person making submission or person authorised to sign on behalf of submitter  Date: 10/1/2015  Postal address of person making submission (if different from previous page):	Gran	ting Stage 1	application	se as soon	as possible	so that
Please tick:    I wish to speak at the hearing in support of my submission   Would you consider presenting a joint case with others who have made a similar submission?   Yes No     I wish to speak at the hearing in support of my submission?   Yes No     I wish to speak at the hearing in support of my submission?   Yes No     I wish to speak at the hearing in support of my submission?   Yes No     I wish to speak at the hearing in support of my submission?   Yes No     I wish to speak at the hearing in support of my submission?   Yes No     I wish to speak at the hearing in support of my submission?   Yes No     I wish to speak at the hearing in support of my submission?   Yes No     I wish to speak at the hearing in support of my submission?   Date:   I o / I / 2015   Name and phone number (if different from previous page):   Contact person:   Name and phone number (if different from previous page):   Other phone:   Name and phone number (if different from previous page):   Other phone:   Name and phone number (if different from previous page):   Name and phone number (if different from previous page):   Name and phone number (if different from previous page):   Name and phone number (if different from previous page):   Name and phone number (if different from previous page):   Name and phone number (if different from previous page):   Name and phone number (if different from previous page):   Name and phone number (if different from previous page):   Name and phone number (if different from previous page):   Name and phone number (if different from previous page):   Name and phone number (if different from previous page):   Name and phone number (if different from previous page):   Name and phone number (if different from previous page):   Name and phone number (if different from previous page):   Name and phone number (if different from previous page):   Name and phone number (if different from previous page):   Name and phone number (	Please tick:  I wish to speak at the hearing in support of my submission  Would you consider presenting a joint case with others who have made a similar submission?  Yes No  do not wish to speak at the hearing in support of my submission  3. Signature  Signature of person making submission or person authorised to sign on behalf of submitter  Date: 10/1/2025  Postal address of person making submission (if different from previous page):	the	trail constr	uction can	commence o	ind be con	npleted
Please tick:  I wish to speak at the hearing in support of my submission  Would you consider presenting a joint case with others who have made a similar submission?  Yes No  Jo not wish to speak at the hearing in support of my submission  3. Signature  Signature of person making submission or person authorised to sign on behalf of submitter  Date: 10/1/2015  Postal address of person making submission (if different from previous page):  Same as an page 1.  Name and phone number (if different from previous page):  Contact person:  Mobile:  Other phone:	Please tick:  I wish to speak at the hearing in support of my submission  Would you consider presenting a joint case with others who have made a similar submission?  Yes No  do not wish to speak at the hearing in support of my submission  3. Signature  Signature  Signature of person making submission or person authorised to sign on behalf of submitter  Date: 10/1/2025  Postal address of person making submission (if different from previous page):	a) before	us older	rate payers	miss out o	n enjoying	1+1
Please tick:  I wish to speak at the hearing in support of my submission  Would you consider presenting a joint case with others who have made a similar submission?  Yes No  Jone of not wish to speak at the hearing in support of my submission  3. Signature  Signature of person making submission or person authorised to sign on behalf of submitter  Date: 10/1/2015  Postal address of person making submission (if different from previous page):  Same as an page 1.  Name and phone number (if different from previous page):  Contact person:  Mobile:  Other phone:	Please tick:  I wish to speak at the hearing in support of my submission  Would you consider presenting a joint case with others who have made a similar submission?  Yes No  do not wish to speak at the hearing in support of my submission  3. Signature  Signature of person making submission or person authorised to sign on behalf of submitter  Date: 10/1/2025  Postal address of person making submission (if different from previous page):	- And	before some	other Dis	frict creates	something:	Similar
I wish to speak at the hearing in support of my submission  Would you consider presenting a joint case with others who have made a similar submission?  Yes No  J do not wish to speak at the hearing in support of my submission  3. Signature  Signature of person making submission or person authorised to sign on behalf of submitter  Date: 10/1/2025  Postal address of person making submission (if different from previous page):  Same as an page 1.  Name and phone number (if different from previous page):  Contact person:  Mobile:  Other phone:	I wish to speak at the hearing in support of my submission  Would you consider presenting a joint case with others who have made a similar submission?  Yes No  I do not wish to speak at the hearing in support of my submission  3. Signature  Signature of person making submission or person authorised to sign on behalf of submitter  Date: 10/1/2025  Postal address of person making submission (if different from previous page):	before	we do. Ti	me is of the	he essence,		
Postal address of person making submission (if different from previous page):  Same as on page 1.  Name and phone number (if different from previous page):  Contact person:  Mobile:  Other phone:	Postal address of person making submission (if different from previous page):		to speak at the ricaring	m support of my submis	3011		
Postal address of person making submission (if different from previous page):  Same as on page 1.  Name and phone number (if different from previous page):  Contact person:  Mobile:  Other phone:	Postal address of person making submission (if different from previous page):		son making submission (	or person authorised to	sion on behalf of submitter		
Postal address of person making submission (if different from previous page):  Some as on page   Name and phone number (if different from previous page):  Contact person:  Mobile:  Other phone:	Postal address of person making submission (if different from previous page):	Orginatary of porce	/ -		, <u>, , , , , , , , , , , , , , , , , , </u>		1/2025
Name and phone number (if different from previous page):  Contact person:  Mobile:  Other phone:	Same as on page 1.	Postal address o	f person making submiss	sion (if different from pre	evious page):		
Contact person:  N A Other phone:			Same as or	page 1.			
Mobile: Other phone:	Name and phone number (if different from previous page):	Name and phone	e number (if different from	n previous page):			
	Contact person:	Contact person:	N/.				
Email:	Mobile: Other phone:	Mobile:	/A		Other phone:		
	Email:	Email:					

## **Resource Consent Application**

Form 13

Under Section 96 of the Resource Management Act 1997.



Time: 11: SZAM CUSTOMER SERVICES



	n must also be given to the resource consent n your submission is available to the public (c	
1. Person making submiss	ion The Hard State of the State	
Name in full: Morley Dennis an Sumame: Address:	d Cheryl First Name(s)	
488 Kaiaua Rd No. Street/Road Tolaga Bay		Suburb
Town/City Mobile: 027 686 9432	Other p	Postcode Phone: 06 868 8878
Email: tekopuni.kaiaua@gmail.c	om	
2. Submission on		
Application No: GDC. DL-20  Name of applicant: Te Ara Tipu		77-00,LV2023-112078-00, BOPRC:RM23-0508-AP ODC RC
Type of resource consent applie	d for: Discharge to land use - Work in a river/lak	ebed- Land use - Land distrubance, Vegitation Clerance
Brief description of proposed ac	tivity: Te Ara Tipuna Trail	
I support the application	I oppose the application I am neutro	al to the application (neither support or oppose)
We oppose the Te Ara Tipuna Trai We totally support the concept of the with the trail being so close to a wo very unstable due to recent weather	rking farm, We are concerned for the Trail users versels events, also the dangers associated with the stock	olaga bay of our and our whanau privacy also the dangers associated whom maybe in danger due to the land conditions which are , dogs and other animals associated with our farm.
The reasons for making my sub-	mission are (briefly describe the reasons for y	our views, attach further pages if necessary):
Loss of privacy for us and our Wha	nau, risks associated with a working farm should s	someone wander - Animals, Dogs, Machinery, Stock etc
Office use only	The second secon	
Office use only	Sunnort Or	pose W.T.B.H N.B.H

Submission on Resource Consent Application - August 2020

i wish the disponie district council to make th						
Waynould like the Cicheres District Come II	e following decision (give details, including the nature of any conditions sough					
We would like the Gisborne District Council to move the trail from our boundry as we are concerned that people may get hurt using the trail, the grounds and the road associated near our farm, the grounds and roads are very unstable and dangerous, our farm is a working farm and needs						
grounds and the road associated near our farm, the grounds and roads are very unstable and dangerous, our farm is a working farm and poses						
many risks should any one wander from the propo						
	etting hurt, having this trail on our boundry places resposiblilities on us that are beyon	nd our				
control.						
We would like to suggest that a representative fron	n Gisborne District Council and a represenattive from Te Ara Tipuna come and WALI	K the				
trail rather than just look at it from a computer and	l experience what the concerns for privacy are and what the risks and dangers are for t	rail us				
Please tick:						
I wish to speak at the hearing in support of	f my submission					
		No				
		NO				
✓ I do not wish to speak at the hearing in su	oport of my submission					
3. Signature						
Signature of person making submission or per	son authorised to sign on behalf of submitter					
	( An					
A.1-m. 1	Date: 10.01.2025					
Postal address of person making submission (	if different from previous page):					
Postal address of person making submission (  Name and phone number (if different from pre						
		н				
Name and phone number (if different from pre		н				
Name and phone number (if different from pre	vious page):					
Name and phone number (if different from pre Contact person:  Mobile:  Email:	vious page): Other phone:	H				
Name and phone number (if different from pre Contact person:  Mobile:  Email:	vious page): Other phone:	+0.00				
Name and phone number (if different from pre Contact person: Mobile:	vious page):  Other phone:					
Name and phone number (if different from pre Contact person: Mobile:	vious page):  Other phone:					
Name and phone number (if different from pre Contact person: Mobile:	vious page): Other phone:					
Name and phone number (if different from pre Contact person: Mobile:	vious page):  Other phone:					
Name and phone number (if different from pre Contact person: Mobile:	vious page):  Other phone:					
Name and phone number (if different from pre Contact person: Mobile:	vious page):  Other phone:					
Name and phone number (if different from pre Contact person: Mobile:	vious page):  Other phone:					
Name and phone number (if different from pre Contact person:  Mobile:  Email:	vious page):  Other phone:					
Name and phone number (if different from pre Contact person:  Mobile:  Email:	vious page):  Other phone:					
Name and phone number (if different from pre Contact person:  Mobile:  Email:	vious page):  Other phone:					
Name and phone number (if different from pre Contact person:  Mobile:  Email:	vious page):  Other phone:					
Name and phone number (if different from pre Contact person:  Mobile:  Email:	vious page):  Other phone:					
Name and phone number (if different from pre Contact person:  Mobile:  Email:	vious page):  Other phone:					
Name and phone number (if different from pre Contact person:  Mobile:  Email:	vious page):  Other phone:					
Name and phone number (if different from pre Contact person:  Mobile:  Email:	vious page):  Other phone:					

Received date:

Submission on Resource Consent Application - August 2020

## **Resource Consent Application**

Form 13 Under Section 96 of the Resource Management Act 1991.



GISBORNE DISTRICT COUNCIL RECEIVED

2 2 JAN 2025

Time: 11: 52am CUSTOMER SERVICES

1 Person making submission		
	Hill Alan and Barbara	
Name in full: Morley Dennis and Chery	1	
Sumarne: Address:	First Name(8)	
488 Kaiaua Rd		
No Street/Road		Suburb
Tolaga Bay		
Town/City		Postcode
Mobile: 027 686 9432	Other phone: 06	868 8878
Email: tekopuni.kaiaua@gmail.com		
2 Submission on		
2. Submission on		
Application No: GDC. DL-2023-1120	074-00, LR-2023-112076-00,LL-2023-112077-00,LV2	023-112078-00, BOPRC:RM23-0508-AP ODC RC
Name of applicant Te Ara Tipuna Char	ritable Trust	
	Discharge to land use - Work in a river/lakebed- Land	duce Land distrubance Vegitation Clerance
Type of resource consent applied for.	Discharge to land use - Work in a river/lakebed- Lane	duse - Land distribunce, vegitation dictables
Brief description of proposed activity:	Te Ara Tipuna Trail	
I support the application	ppose the application I am neutral to the a	pplication (neither support or oppose)
Clearly state which parts of the applica	tion you support or oppose or wish to have ame	nded:
We oppose the Te Ara Tipuna Trail being s	so close to our property 488 Kaiana Rd, Tolaga bay	
We totally support the concept of the Trail	idea but are very concerned with the loss of our and	our whanau privacy also the dangers associated
with the trail being so close to a working fa very unstable due to recept weather events.	rm, We are concerned for the Trail users whom may also the dangers associated with the stock, dogs and	other animals associated with our farm.
The same of the same woulder every		
The reasons for making my submission	are (briefly describe the reasons for your views	, attach further pages if necessary):
•		
Loss of privacy for us and our Whanau, ris	ks associated with a working farm should someone w	rander - Animals, Dogs, Machinery, Stock etc

A copy of your submission must also be given to the resource consent applicant as soon as possible.

PO Box 747. Gisborne 4040 • 06 8672049 • 0800 653 800 • notifiedrc@gdc.govt.nz • www.gdc.govt.nz • 🚯 GisborneDC

Support Oppose W.T.B H N.B.H

Page 1 of 2

Please tick:  I wish to speak at the hearing Would you consider presenting	a joint case with others who have made a similar submission?
I do not wish to speak at the h	aring in support of my submission
Signature of person making hubmy	Barb Hill Balb Date: 10.01.2025  bmission (if different from previous page):
Name and phone number (if differe Contact person:	t from previous page):
Mobile:	Other phone:
Change Base	bHill  Mibile Nº 0274949789  Sela Street  Email aboutill + Arq. c.,  Pring reld  RoioRVA 36K,
Submission on Resource Consent Application — Augus	020 Pago 2 of 2

PO Box 747, Gisborne 4040 • 06 8672049 • 0800 653 800 • notifiedrc@gdc.govt.nz • www.gdc.govt.nz • **©** GisborneDC

I wish the Gisborne District Council to make the following decision (give details, including the nature of any conditions sought): We would like the Gisborne District Council to move the trail from our boundry as we are concerned that people may get hurt using the trail, the grounds and the road associated near our farm, the grounds and roads are very unstable and dangerous, our farm is a working farm and poses

We do not want the worry or concerns of people getting hurt, having this trail on our boundry places resposibilities on us that are beyond our We would like to suggest that a representative from Gisborne District Council and a representative from Te Ara Tipuna come and WALK the trail rather than just look at it from a computer and experience what the concerns for privacy are and what the risks and dangers are for trail users.

many risks should any one wander from the proposed trail.

## **Resource Consent Application**

Received date:

Submission on Resource Consent Application - August 2020

Form 13 Under Section 96 of the Resource Management Act 1991.



1. Person mak	king submission			
Si Address:	IAENGA urname: BEDFORD STREET		ANNE First Name(s)	NORTHLAND
No. WELLNGTON Town/City	Street/Road			Suburb 6012 Postcode
Mobile: 0220504			Other phone:	
	enga@outloook.com			
. Submission	1 on			
pplication No:	No: LU-2020-1120	74		
lame of applica	nt: Te Ara Tipuna Ch	aritable Trust		
ype of resource	e consent applied for:	Multiple resource con	sents to enable the design an	nd construction of Stage 1 of the Te Ara Tipuna Trai
rief description	of proposed activity:	Public walking trail -	500km from Gisborne arour	nd the coast to Opotiki.
			oppose or wish to have ar	ews, attach further pages if necessary):
ee separate sheet.				

Support

Oppose

W.T.B H

I wish the Gishorne District Council to mak	e the following decision (give details, including the	nature of any conditions sought):
To reject the multiple resource consents to ena	ble the design and construction of Stage 1 of the Te Ara	Tipuna Trail.
10 reject the multiple resource consents to cha	ble the design and construction of ourgo 2 as and	•
	*	
	4	
	3	
Please tick:		
I wish to speak at the hearing in suppo		
2002.E-3 시간 18 12 12 12 12 12 12 12 12 12 12 12 12 12	case with others who have made a similar submiss	sion? ✓ Yes No
✓ I do not wish to speak at the hearing in	n support of my submission	
3. Signature		
Signature of person making submission of	r person authorised to sign on behalf of submitter	
A Hanser		Date: 21st Jan 2025
Postal address of person making submiss	ion (if different from previous page):	
Contain dearloss of person maximing comments		
Name and phone number (if different from	r previous page):	
Contact person:		
Mobile:	Other phone:	
Email:		

### 21st January 2025

To Whom It May Concern at Gisborne District Council,

Reference: LU-2020-112074

I am writing to express my strongest opposition to the resource consent application for the construction, operation, and maintenance of the recreational pathway, 'Te Ara Tipuna', by Te Ara Tipuna Charitable Trust.

As Anne Haenga, a representative of Tiki Tiki, Ngati Puai, Whanau Hinerupe, a landowner, I submit the following reasons for my objections.

Firstly, the initial resource consent application should have been directed to the 40-plus Marae along the coast that uphold the mana of Ahi Kaa. Instead, Te Ara Tipuna Charitable Trust's scattered consultations along the coast are not considered a just or fair process. By failing to respect our tikanga and provide Marae with the opportunity to approve or reject this proposal, (Te Ara Tipuna Charitable Trust) TAT has shown disrespect to the whānau and hapū who hold the mana of the whenua over which they propose to build a walkway for tourists. This disregard for our rights and responsibilities undermines the mana of the whenua and the authority of those who have long been its kaitiaki.

Furthermore, Marae should have facilitated the first consent process ensuring that whānau-hapu and landowners were given the time and safe space to express their views. The outcomes of these hui could then have been formally presented to the TAT Board as the official response from the hapū regarding the consent application. This approach would have demonstrated a genuine respect for our tikanga and the mana of our whenua.

The current approach, however, mirrors the exploitative tactics used by major corporations to strip us of our resources. Instead of seeking consent from ahi kaa and the landowners, TAT has handed over the mana of our whenua to the Gisborne District Council to decide whether this kaupapa should progress.

We are already grappling with ongoing challenges to our rights, and now we are compelled to make another submission to defend our rangatiratanga from being undermined by the actions of a select few. The TAT kaupapa seeks to plan, design, and speak over our whenua, much like corporations do. They promise increased employment opportunities, suggest that Marae should open their doors to tourists, and propose opening our remote communities to the world. These actions trivialize our connection, our whakapapa, and our deep love for our whenua.

In conclusion, I object to the resource consent application for the following reasons:

- 1. Failure to respect tikanga and the mana of ahi kaa.
- 2. Inadequate consultation process.
- 3. Lack of consent from whānau-hapu and landowners.
- 4. Exploitative tactics mirroring those used by corporations.
- 5. Disregard for our connection, whakapapa, and love for our whenua.
- 6. Divisive and disrespectful approach.
- 7. Trivialization of our connection to our whenua.

I urge the Gisborne District Council to consider these concerns and to reject the resource consent application for the proposed recreational pathway. The mana of our whenua is not theirs to claim or control; it is a sacred and inherent part of our identity as Māori people.

Yours sincerely,

Anne Haenga

Wellington,

Ngati Puai, Whanau Hinerupe: Landowner.

## **Resource Consent Application**

Form 13

Under Section 96 of the Resource Management Act 1991.



٠,	d	6		
		۰	۲	
		Ł	ı.	
		С		
	ч			~

A copy of your submission must also be given to the resource consent applicant as soon as possible. All information provided in your submission is available to the public (on request).

1. Person making submission		
Name in full: Haenga -Melvin	Bernice Rose	
Surname: Address:	First Name(s)	
67 Taylor Terrace		Tawa
No. Street/Road		Suburb
Wellington		5028
Town/City  Mobile: 0224794810	Other phone:	Postcode
2. Submission on		
Application No: LU-20-112074		
Name of applicant: Te Ara Tipuna Charitable Trust		
Type of resource consent applied for: Multiple resource co	onsents to enable the design and	construction of Stage 1 of the Te Ara Tipuna Trail
Brief description of proposed activity: Public walking trail	- 500km from Gisborne around	the coast to Opotiki.
☐ I support the application ✓ I oppose the applica	tion I am neutral to the	application (neither support or oppose)
The reasons for making my submission are (briefly descr	ibe the reasons for your view	vs, attach further pages if necessary):
See two page separate sheets.		
Office use only		
Received date:	Support Oppose	W.T.B H N.B.H
Submission on Resource Consent Application – August 2020		Page 1 of 2

I wish the Gishorne District Council to make the follo	owing decision (give details, including the nature of any co	anditions sought).
To reject the multiple resource consents to eable the design		mantono odugne).
J		
	w	
Please tick:		
I wish to speak at the hearing in support of my s Would you consider presenting a joint case with		Yes No
I do not wish to speak at the hearing in support		tes No 💌
3. Signature		
Signature of person making submission or person a	authorised to sign on behalf of submitter	
Zan		
		3.1,25
Postal address of person making submission (if different person per	erent from previous page):	
Name and phone number (if different from previous	page):	
Contact person:		
Mobile:	Other phone:	
Email:		
Lineal.		

### 23rd January 2025

To Whom It May Concern at Gisborne District Council,

Reference: LU-2020-112074

I am writing to express my strongest opposition to the resource consent application for the construction, operation, and maintenance of the recreational pathway, 'Te Ara Tipuna', by Te Ara Tipuna Charitable Trust.

As Bernice Haenga-Melvin, a representative of Tiki Tiki, Ahi Kaa, Nagti Puai, Whanau Hinerupe, landowner, I submit the following reasons for my objections.

Firstly, the initial resource consent application should have been directed to the 40-plus Marae along the coast that uphold the mana of Ahi Kaa. Instead, Te Ara Tipuna Charitable Trust's scattered consultations along the coast are not considered a just or fair process. By failing to respect our tikanga and provide Marae with the opportunity to approve or reject this proposal, (Te Ara Tipuna Charitable Trust) TAT has shown disrespect to the whānau and hapū who hold the mana of the whenua over which they propose to build a walkway for tourists. This disregard for our rights and responsibilities undermines the mana of the whenua and the authority of those who have long been its kaitiaki.

Furthermore, Marae should have facilitated the first consent process ensuring that whānau-hapu and landowners were given the time and safe space to express their views. The outcomes of these hui could then have been formally presented to the TAT Board as the official response from the hapū regarding the consent application. This approach would have demonstrated a genuine respect for our tikanga and the mana of our whenua.

The current approach, however, mirrors the exploitative tactics used by major corporations to strip us of our resources. Instead of seeking consent from ahi kaa and the landowners, TAT has handed over the mana of our whenua to the Gisborne District Council to decide whether this kaupapa should progress.

We are already grappling with ongoing challenges to our rights, and now we are compelled to make another submission to defend our rangatiratanga from being undermined by the actions of a select few. The TAT kaupapa seeks to plan, design, and speak over our whenua, much like corporations do. They promise increased employment opportunities, suggest that Marae should open their doors to tourists, and propose opening our remote communities to the world. These actions trivialize our connection, our whakapapa, and our deep love for our whenua.

In conclusion, I object to the resource consent application for the following reasons:

- 1. Failure to respect tikanga and the mana of ahi kaa.
- 2. Inadequate consultation process.
- 3. Lack of consent from whānau-hapu and landowners.
- 4. Exploitative tactics mirroring those used by corporations.
- 5. Disregard for our connection, whakapapa, and love for our whenua.
- 6. Divisive and disrespectful approach.
- 7. Trivialization of our connection to our whenua.

I urge the Gisborne District Council to consider these concerns and to reject the resource consent application for the proposed recreational pathway. The mana of our whenua is not theirs to claim or control; it is a sacred and inherent part of our identity as Māori people.

Bernice Haenga Melvin

Wellington,

Ahi Kaa, Ngati Puai, Whanau Hinerupe: Landowner.